



## Antiguan rainfall variability, 1770–1890

A. J. Berland et al.

# Documentary-derived chronologies of rainfall variability in Antigua, Lesser Antilles, 1770–1890

A. J. Berland, S. E. Metcalfe, and G. H. Endfield

School of Geography, University of Nottingham, University Park, NG7 2RD, UK

Received: 26 February 2013 – Accepted: 18 March 2013 – Published: 25 March 2013

Correspondence to: A. J. Berland (lgxajb@nottingham.ac.uk)

Published by Copernicus Publications on behalf of the European Geosciences Union.

Title Page

Abstract

Introduction

Conclusions

References

Tables

Figures

◀

▶

◀

▶

Back

Close

Full Screen / Esc

Printer-friendly Version

Interactive Discussion



## Abstract

This paper presents the first extensive reconstruction of precipitation variability in the Lesser Antilles using historical documentary sources. Over 13 250 items of documentation pertaining to Antigua from the period 1769–1890 were consulted, including missionary, plantation and governmental papers as well as contemporary scholarly publications. Based on the predominant meteorological conditions observed throughout the island, each “rain-year” (December–November) was assigned one of five classifications (very wet, wet, “normal”, dry and very dry). Local weather references relating to seven plantations in central-eastern Antigua were grouped according to dry (December–April) and wet seasons (May–November), each of which were also categorised in the aforementioned manner. Results comprise individual island-wide and central-eastern Antigua chronologies of relative precipitation levels, spanning the rain-years 1769–1770 to 1889–1890 and 1769–1770 to 1853–1854 respectively. The former is compared with available instrumental data for 1870–1890. Significant dry phases are identified in the rain-years 1775–1780, 1788–1791, 1820–1822, 1834–1837, 1844–1845, 1859–1860, 1862–1864, 1870–1874 and 1881–1882, while wet episodes were 1771–1774, 1833–1834, 1837–1838, 1841–1844, 1845–1846 and 1878–1881. Evidence for major wet and dry spells is presented and findings evaluated within wider historical and palaeoclimatic contexts.

## 1 Introduction

The Lesser Antilles, in the Southern Caribbean, are subject to highly variable interannual precipitation and prolonged periods of rainfall abundance or deficiency which can have profound socioeconomic consequences. Widespread drought in 2009–2010 witnessed a 20 % drop in total agricultural production in St. Vincent and the Grenadines, the loss of nearly half the Dominican banana crop and serious water shortages, food price increases and wildfire damage in many islands (Farrell et al., 2010). Furthermore,

CPD

9, 1535–1564, 2013

## Antiguan rainfall variability, 1770–1890

A. J. Berland et al.

Title Page

Abstract

Introduction

Conclusions

References

Tables

Figures

◀

▶

◀

▶

Back

Close

Full Screen / Esc

Printer-friendly Version

Interactive Discussion



the Intergovernmental Panel on Climate Change has identified the circum-Caribbean as a region of “increased vulnerability to extreme events” of this nature in the future (Magrin et al., 2007, p. 606).

Investigations of historical climate fluctuations are essential for understanding the mechanisms that modulate the occurrence of extreme events and, thus, forecasting possible changes in their frequencies (Mock, 2007). While many high-resolution reconstructions of pre-instrumental hurricane activity and sea surface temperatures (SSTs) have been undertaken in the Caribbean (e.g. Chenoweth, 2006; Kilbourne et al., 2008), there are few comparable studies of precipitation variations. Research by Chenoweth (2003) and Mendoza et al. (2007) for Jamaica and the Yucatan Peninsula respectively illustrate that historical records represent a valuable source of information about past rainfall variability.

This paper presents the first extensive precipitation reconstruction in the Caribbean. A range of published and unpublished sources pertaining to Antigua are employed to construct sequences of annual and seasonal rainfall variability in the island, spanning 1770–1890 and 1770–1854 respectively. The evidence for major wet and dry spells, interpretation of findings and scope for comparison with other palaeoclimate records are discussed.

## 2 Study location and climatic setting

Antigua is situated in the northern Lesser Antilles (Fig. 1). It is a small ( $\sim 280 \text{ km}^2$ ), predominantly low-lying limestone island (40–120 m a.s.l.) with a mountainous volcanic zone in the southwest (peaks  $> 300 \text{ m a.s.l.}$ ). Average temperatures fluctuate from 25–28 °C throughout the year. Mean annual precipitation is 1184 mm, 70–80 % of which typically falls in the wet season between May and November (Antigua and Barbuda Meteorological Service, henceforth ABMS, 2013). An initial precipitation peak is normally experienced in May, a relative minimum in June and a maximum in October–November (Fig. 2a). Spatial variations in precipitation occur in accordance with the

CPD

9, 1535–1564, 2013

## Antiguan rainfall variability, 1770–1890

A. J. Berland et al.

Title Page

Abstract

Introduction

Conclusions

References

Tables

Figures

◀

▶

◀

▶

Back

Close

Full Screen / Esc

Printer-friendly Version

Interactive Discussion



island's topography; from 1992–2011, mean annual rainfall at Jolly Hill in the volcanic zone was 1393 mm, while at Coolidge in the north and Renfrew Park in the central “low-lands” (Fig. 1) the equivalent figures were 1044 and 1134 respectively (ABMS, 2013).

The annual rainfall regime of the Caribbean is driven by seasonal migrations of the Inter Tropical Convergence zone (ITCZ) and North Atlantic High (NAH). During the boreal winter, the former occupies an approximately equatorial position and the latter spreads from the Atlantic Ocean to the North American landmass. This results in strong easterlies and relatively low SSTs in the region, inducing subsidence and dry conditions. Precipitation arises from occasional incursions of mid-high latitude cold fronts, though these rarely extend further southeast than Puerto Rico (Taylor and Alfaro, 2005). Between late spring and autumn the NAH shifts offshore and poleward, the ITCZ to a latitude of 6–10° N, SSTs increase and the Trade Winds converge over the basin, encouraging convective rainfall (Hastenrath, 1976; Gianni et al., 2000). African easterly waves propagate into the Caribbean from June to early November, intermittently developing into tropical cyclones, and contribute significantly to summer precipitation totals (Taylor and Alfaro, 2005).

Antigua experiences considerable interannual precipitation variability (Fig. 2b), which is known to be driven by the El Niño-Southern Oscillation (ENSO) and North Atlantic Oscillation (NAO). The former affects early and late stages of the wet season differently. Its warm (cold) phase is associated with drier-than-normal (wetter-than-normal) conditions in the Caribbean from July–October of the year of onset and above (below) average precipitation around April–June the following year (Gianni et al., 2001a). Caribbean rainfall is negatively correlated with the NAO, its positive phase suppressing precipitation until May–June, after which its effects subside gradually (Gianni et al., 2001b).

CPD

9, 1535–1564, 2013

## Antiguan rainfall variability, 1770–1890

A. J. Berland et al.

Title Page

Abstract

Introduction

Conclusions

References

Tables

Figures

◀

▶

◀

▶

Back

Close

Full Screen / Esc

Printer-friendly Version

Interactive Discussion



3 Data sources

This study employs a variety of archival sources held in the United Kingdom, in the form of plantation, missionary and government records (Table 1). These consist primarily of unpublished, precisely-dated documents written in Antigua by permanent residents of the island.

Plantation records represent a major part of Antigua’s documentary heritage. From the seventeenth through nineteenth centuries, the principal driver of the colonial economy was sugar production, to which most cultivable land was dedicated. This research utilises papers relating to the sugar estates of the Britain-based Codrington and Tudway families. By the mid-1700s, these families respectively owned five and two plantations located in central-eastern Antigua (Fig. 1), which they retained until the early twentieth century. Documentation concerning these properties was compiled by various individuals connected with the sugar industry, chiefly a relatively small number of plantation managers who served for up to 19 yr. Being crucial for sugarcane yields, meteorological conditions received frequent commentary in their correspondence, often enabling the identification of monthly-seasonal variability.

Missionary correspondence pertains to the Society for the Furtherance of the Gospel, known also as the Moravians, whose evangelical work began at their mission station in St. John’s in 1756. Their operations expanded substantially during the subsequent century, with the establishment of another nine stations throughout Antigua (Fig. 1). Letters, mission diaries and miscellaneous reports were sent regularly to Moravian headquarters in Britain and Germany. Such documentation formed the basis of voluminous “Periodical Accounts”, which reported on the spiritual and physical welfare of the missionaries and their congregations globally.

Of particular value due to its abundance and temporal continuity, was the correspondence of the governors of Antigua, which kept the British Colonial Office abreast of affairs in the island. From 15 to 258 letters and enclosures were sent every year covering topics ranging from the economy to natural disasters. Enclosures comprised copies

CPD

9, 1535–1564, 2013

Antiguan rainfall variability, 1770–1890

A. J. Berland et al.

Title Page

Abstract

Introduction

Conclusions

References

Tables

Figures



Back

Close

Full Screen / Esc

Printer-friendly Version

Interactive Discussion



of legislative minutes, statistical data and thematic reports prepared by government officials. Both government and missionary records were a rich source of information on meteorological extremes, furnishing detailed accounts of major droughts and periods of excessive rainfall. They also afforded an island-wide perspective, including both general and location-specific reports.

In addition to archival collections, the following contemporary publications were consulted: Collins (1792), Lanaghan (1844), Nicholson (1866), Oliver (1894), SFG (1856), Sturge and Harvey (1838) and Young (1801). These include histories of Antigua and the Moravian missionaries, travel accounts and medical studies.

## 4 Methods of analysis

A method akin to that of Nash and Endfield (2002) was adopted for a semi-quantitative analysis of relative precipitation levels. All material from 1769 to 1891 was read, where possible chronologically, and passages regarding the state of the climate transcribed verbatim including historical spelling conventions. This information consisted of (1) descriptions of extreme weather events and (2) anecdotal observations of short- or long-term variations of weather conditions, such as remarks about the timing of rainy season onset or prolonged wetter or drier periods. Information of potential value for contextualising such findings was also recorded. This included indirect evidence of meteorological conditions (e.g. references to crop yields or water availability), details of non-meteorological factors implicated in harvest failures or food shortages and comments about the environment unrelated to climate. Most accounts specified the dates of the phenomena to which they referred. Where dates were unspecific or omitted, comparison with other sources often enabled their timing to be constrained. Records for which it remained impossible to assign even approximate dates were excluded from the reconstruction. Particular care was taken when interpreting published sources, as it was occasionally unclear whether these were based on direct observations. Such accounts were treated as auxiliary to firsthand reports. Transcripts of the Tudway letters

## Antiguan rainfall variability, 1770–1890

A. J. Berland et al.

Title Page

Abstract

Introduction

Conclusions

References

Tables

Figures



Back

Close

Full Screen / Esc

Printer-friendly Version

Interactive Discussion



and relevant entries in the Moravians' Periodical Accounts were compared with over 100 original documents used to compile those records. This revealed no significant discrepancies between sources.

The data collected was used to produce an island-wide and a central-eastern Antiguan precipitation record which are discussed in the following sections.

### 4.1 Island-wide precipitation reconstruction

All direct references to meteorological phenomena (i.e. categories 1 and 2 above) throughout Antigua were compiled chronologically. These consisted of passages discussing weather patterns or events experienced generally in the island or at multiple disparate locations in a given period. Isolated references to conditions at a single location were excluded. The selected extracts were analysed in accordance with the Antiguan rain-year (December–November). Based on the predominant balance of climatic conditions reported, each rain-year from 1769–1770 to 1889–1890 was categorised as one of the following: very wet, wet, “normal” (i.e. seasonable rains), dry or very dry. These classifications have been used widely to reconstruct precipitation variability in southern Africa (e.g. Nash and Endfield, 2002; Kelso and Vogel, 2007; Nash and Grab, 2010). Examples of extracts typifying each category are shown in Table 2. To gauge the confidence of classification assignments, the results of this process were compared with the total number of sources and data points (i.e. references to rainfall or a lack thereof at a given time) available for each rain-year.

Thirty-four rain-years were not categorised because of a lack of conclusive weather references. For all of these but one, between 40 and 187 documents written by a variety of observers were consulted. Given the temporal regularity and abundance of this documentation, it is reasonable to conjecture that if major deviations from “normal” conditions had been experienced they would have been reported. These rain-years have thus been tentatively labelled as “assumed normal” to indicate that this classification lacks explicit confirmation. Only five documents were available for 1786–1787, so this rain-year is unclassified.

### Antiguan rainfall variability, 1770–1890

A. J. Berland et al.

Title Page

AbstractIntroduction

ConclusionsReferences

TablesFigures

I◀▶I

◀▶

BackClose

Full Screen / Esc

Printer-friendly Version

Interactive Discussion



**Antiguan rainfall  
variability, 1770–1890**

A. J. Berland et al.

Title Page

Abstract

Introduction

Conclusions

References

Tables

Figures

◀

▶

◀

▶

Back

Close

Full Screen / Esc

Printer-friendly Version

Interactive Discussion



The potential for calibrating results is limited by the absence of standardised instrumental data prior to 1928. Nonetheless, a continuous series of monthly rainfall figures recorded at St. John's public library is provided by Oliver (1894) for 1870–1887 and the Blue Books for 1887–1889. Equivalent figures are included in the 1890 Blue Book for a “government laboratory” in St. John's. Auchinleck (1956) presents another series, consisting of annual rainfall totals for 1874–1949 averaged from measurements taken throughout Antigua. The documentary-derived chronology was compared with annual totals for each rain-year calculated from the St. John's series and figures for corresponding calendar years provided by Auchinleck. This revealed broad agreement between data sets. Certain caveats should, however, be acknowledged. There is no information available about the instruments or procedures used to obtain the rainfall measurements in question. This makes their precision uncertain, though the annual precipitation cycle exhibited by the monthly means of the St. John's data (not shown) does match that derived from modern data (Fig. 2a). The Auchinleck series incorporates varying numbers of precipitation records in each year, the origins of which are unspecified. Annual totals are, therefore, not strictly comparable.

## 4.2 Central-eastern Antiguan precipitation reconstruction

Plantation papers related chiefly to estates situated within a relatively small area in central-eastern Antigua (Fig. 1). These sources regularly reported on meteorological conditions, often enabling local inter-seasonal variability to be identified. To this end, all direct references to weather phenomena were collated and analysed according to the dry season (December–April) and wet season (May–November) of each rain-year. The fivefold classification system described previously was applied to reflect the predominant conditions reported in each season, with careful consideration of the “normal” weather patterns expected at different times of year. Due to the paucity of relevant records after the mid-1850s, the resulting chronology covers 1769–1770 to 1853–1854. Within this period, a shortage of data points made it impossible to classify 39 individual



seasons. Numbers of documents and data points for each rain-year were, as before, used as an approximate measure of classification confidence.

### 4.3 Methodological limitations

Limitations to the use of historical archives for climate reconstruction and the aforementioned fivefold classification system have been discussed extensively elsewhere (e.g. Endfield, 2007; Nash and Grab, 2010) and will receive only brief mention here. First there is the matter of data reliability. All documentary sources have been produced by individuals with unique positionalities, influencing their attitudes, biases and environmental awareness. Information is included or excluded from documents reflecting such factors – which determine perceptions of “normal” climatic conditions and the scale of specific events – as well as the intended readership. Secondly, categorisation of rain-years and seasons into discrete classes is inevitably a subjective and generalised representation of climate variability. Often, classifications had to be assigned to reflect drier conditions in certain months counterbalancing wet weather in others (see Sects. 5.1 and 5.2 for examples). When determining yearly classifications greater weighting was attached to conditions in the wet season, which typically accounts over 70 % of rainfall. Only rain-years/seasons in which meteorological extremes were reported by multiple observers were classed “very wet” or “very dry”. Finally, certain spatial limitations should be considered. Most observers resided either in St. John’s or at a limited number of plantations and mission stations. Even with missionaries writing from nine locations across the island by the mid-1800s, news of weather conditions in isolated or sparsely populated areas was chiefly spread by word of mouth. A degree of inaccuracy may be expected in such instances. With respect to the central-eastern Antiguan chronology, small-scale variations in rainfall distribution may introduce some error. On 23 November 1836, Thomas Foote, manager of the Tudways’ Old Work estate, wrote:

“Within the last ten days some heavy rains have fallen to the West and South of us but so partial that the South side of the New Work had more than any other part of it,

## Antiguan rainfall variability, 1770–1890

A. J. Berland et al.

Title Page

AbstractIntroduction

ConclusionsReferences

TablesFigures

I<>I

<>

BackClose

Full Screen / Esc

Printer-friendly Version

Interactive Discussion



and not one drop on this [estate] or the Lodge. . .” (T/PH/swd/2, T. Foote to R. Tudway, 23 November 1836).

While this passage identifies local differences in rainfall, others reporting conditions at a particular plantation may not.

## 5 Results

In total, 13 258 items of documentation were analysed, producing an almost continuous record of climate data for Antigua spanning 1770–1890. Chronologies of average rainfall conditions throughout the island and at the Tudways’ and Codringtons’ estates in central-eastern Antigua are shown in Figs. 3a and 5a respectively. The trends displayed should be interpreted with consideration of the availability of documentation and weather references (Figs. 3b and 5b). Table 3 displays classification frequencies for both chronologies. Comparison of classifications with available rainfall measurements reveals fair correspondence between documentary-derived and instrumental data sets (Fig. 4).

Results indicate that nine episodes of major drought and six of consistently and/or particularly high rainfall levels were experienced throughout Antigua between 1769–1770 and 1889–1890 (Fig. 3a). Examples of evidence for the duration, severity and spatial variability of the most significant dry and wet phases will now be presented.

### 5.1 Major dry periods

Evidence suggests that the late-1770s witnessed the most protracted episode of drought in the study period. After a wet spell in the early-mid 1770s, plantation correspondence records severe precipitation scarcity throughout Antigua from October 1775 until May 1776, followed by seasonable weather in late summer. Widespread drought was then recurrent from October 1776 to October 1780, during which accounts of extreme rainfall deficiency, harvest failure and subsistence crisis were abundant. For

## Antiguan rainfall variability, 1770–1890

A. J. Berland et al.

Title Page

Abstract

Introduction

Conclusions

References

Tables

Figures

◀

▶

◀

▶

Back

Close

Full Screen / Esc

Printer-friendly Version

Interactive Discussion



example, referring to the Antiguan populace, the governor of the colony wrote the following in May 1779:

“Their present Crops are Distroyed [sic] by a long, very long severe Drought; nor have they now any prospect of a succeeding Crop: they have not had a thorough Season of Rain since October was a Twelve Month. . . Heaven [sic] has denied them not only Seasons but even refreshing Showers from whence they might raise Pulse and Vegetables. . .” (CO152/59, Gov Burt to Lord Germain, 3 May 1779).

Rains in October 1777 were seemingly the only major break in the dry phase. However, several short-lived showery spells were documented in the neighbourhood of the Tudway estates the following two years. Precipitation in early-mid 1780 was observed to have been limited to other areas. For instance, Mainswete Walrond, manager of the Tudway properties, noted that while southwest Antigua had experienced “good weather”, the rains were “by no means general, & all the rest of the island. . . never made so bad a crop” (DD/TD/15/6, M. Walrond to C. Tudway, 29 July 1780). After reportedly mixed conditions in the rain-year 1780–1781, precipitation scarcity returned from early 1782 to mid-1783, leading government officials to complain: “for more than seven years. . . has this unhappy Colony been visited with a Drought” (CO152/63, Legislative petition, 28 May 1783).

Contemporary observations of climatic conditions are relatively sparse in the late-1780s and early-1790s. Nonetheless, retrospective accounts record major droughts from 1788–1791. An overview of past droughts appearing in an 1830s Moravian mission diary recollected that “in 1789 there was no rain for seven months” (PA, Vol.14, p. 444, St. John’s diary, 21 January 1837), while a government report on the same topic dated 1877 stated that “prolonged drought. . . almost entirely destroyed the growing crop” in 1789 and 1790 (CO152/129, report of E. Baynes, 14 May 1877). Conditions in 1791 are documented chiefly in travel writings. For instance, the diary of visiting physician William Young notes that despite the occurrence of “partial rains” that year, the rainy season had “again failed” (Young, 1801, p. 282). Central-eastern Antiguan weather references are abundant for 1790 and 1791, documenting intermittent wet

## CPD

9, 1535–1564, 2013

### Antiguan rainfall variability, 1770–1890

A. J. Berland et al.

Title Page

Abstract

Introduction

Conclusions

References

Tables

Figures

◀

▶

◀

▶

Back

Close

Full Screen / Esc

Printer-friendly Version

Interactive Discussion



spells from winter to early summer and deficient precipitation during the rest of the wet season in both years.

The next major island-wide drought for which there is substantive evidence occurred in the early 1820s. This may reflect the relative shortage of climate references in the first three decades of the 1800s (Fig. 3b). Indeed, even the severe dry spell of 1820–1822 is documented only in administrative correspondence. A governor’s despatch dated 3 October 1822 and containing five enclosures on the matter, conveyed news of “a most severe drought during the last and the present year, such as has not been known for more than thirty years” (CO7/7, Gov. D’Urban to Earl Bathurst, 3 October 1822, Enclosure 4). One report prepared by the legislature a month earlier noted:

“From the scourge of excefsive drought. . . our Public reservoirs and receptacles for wholesome Water, are in most instances empty, and in all much exhausted, our Sugar Crop is reduced to one fourth of its averaged amount, and our ground Provisions and other internal means of subsistence almost totally annihilated” (Ibid., Enclosure 3).

A major drought episode from 1834–1837 is the best documented in this study, with 111 references to climatic conditions available for those rain-years. Precipitation scarcity is recorded across Antigua during much of 1834–1835, save August, which saw moderate rains. There is then evidence of extremely dry conditions from late 1835 through early summer 1837, including multiple reports of up to “13 months without any rain” (PA, Vol. 14, p. 444, St. John’s diary, 21 Jan 1837). By spring 1837, government correspondence had become dominated by discussion of this “most severe, protracted and unprecedented drought” and its socio-economic implications (CO7/47, Gov. Colebrooke to Lord Glenelg, 19 May 1837). Dry conditions appear, however, to have been alleviated in the south-western “highlands” by occasional precipitation in mid and late 1836. Central-eastern Antigua also experienced major drought in 1836 and 1837, but favourable weather in August–December 1835.

Successive rain-years of severe drought are next documented in 1862–1864. After abundant precipitation towards the end of 1862, the first weather observation in 1863, dated 12 June, noted that soils in the outskirts of St. John’s had been “baked by

CPD

9, 1535–1564, 2013

## Antiguan rainfall variability, 1770–1890

A. J. Berland et al.

Title Page

Abstract

Introduction

Conclusions

References

Tables

Figures

◀

▶

◀

▶

Back

Close

Full Screen / Esc

Printer-friendly Version

Interactive Discussion



**Antiguan rainfall  
variability, 1770–1890**

A. J. Berland et al.

Title Page

Abstract

Introduction

Conclusions

References

Tables

Figures

◀

▶

◀

▶

Back

Close

Full Screen / Esc

Printer-friendly Version

Interactive Discussion



long drought nearly as hard as bricks” and water scarcity was becoming widespread (COD/C52, G. Holborow to C. Codrington, 12 June 1863). Thereafter, references to extremely dry conditions persisting until autumn 1864 are abundant and one year later Antigua’s Governor recalled this as a time of “unprecedented Drought extending over twenty months” (CO7/126, O. Eldridge to Gov. Hill, 21 August 1865). No major breaks in the dry spell were identified; however, the Moravians observed transient rains late in the 1863 wet season.

The final multi-year drought period in this study spans 1870–1871 to 1873–1874. Missionary papers indicate below average precipitation in the vicinity of Gracefield and Newfield stations from early-mid 1870, abundant rains immediately after a hurricane in late August and the premature cessation of the year’s wet season throughout Antigua. From then until the arrival of continuous heavy rains in October 1874, recurrent drought is recorded extensively. This was apparently punctuated by short, localised showery spells in autumn 1872 and at the start of that and the following year. Nonetheless, early in 1875, Brother T. Zippel of Gracehill reflected:

“The sufferings of our people from the long seasons of drought and poverty, which have followed one upon another since the hurricane of 1871, it would be useless to describe. . . The island is now on the point of reaping a harvest, the like of which has not been seen for four or five years” (PA, Vol. 29, p. 329, Gracehill annual report 1874).

Three years later, Antigua’s “Colonial Secretary” wrote in detail of the general economic ruin and water shortages consequent of the “succession of severe droughts” from 1871 to 1874 (CO152/129, Report of E. Baynes, 14 May 1877).

**5.2 Major wet periods**

The earliest prolonged wet period in the climate chronologies spans 1771–1774. Rain-year 1771–1772 started with precipitation scarcity, but plantation correspondence reported the arrival of abundant general rains in late July and, in December, Antigua’s Governor reflected that “uncommonly propitious Weather” had prevailed since mid-August (CO152/32, Gov. Payne to Earl Dartmouth, 19 December 1772). 1772–1773

saw another dry winter-spring, after which various sources registered continuous wet weather until autumn 1775. For instance, early that year the Tudways' Antiguan attorney commented that "great falls of rain. . . for sixteen months from ye middle of June 1773 to ye latter end of September 1774" had damaged sugar crops "universally" (DD/TD/15/6, S. Blizard to C. Tudway, 15 March 1775). Central-eastern plantation papers recorded a similar sequence of conditions in the early-mid 1770s.

Between the 1780s and 1820s, six isolated "wet" rain-years were registered throughout Antigua, though this may reflect the paucity of conclusive weather references for that period (Fig. 3). Extremely wet conditions are next exhibited clearly during the rain-years 1833–1834 and 1837–1838. Precipitation abundance was first reported in February 1834, when, according to the Gracehill mission diary, there was "so much storm and rain, that the oldest inhabitants never remembered the like at this season" (PA, Vol. 13, p. 233, Gracehill diary 1834). Missionary and plantation papers recorded intermittent downpours during the subsequent five months, while assembly-member William Byam commented that from August to December "heavy torrents of rain, washes, &c. [etc.] prevailed" (CO7/42, Report of N. Nugent, July 1835). Another government official asserted that 60.83 inches (~ 1545 mm) of rain had fallen during 1834 (Ibid.). Although the reliability of this figure cannot be verified, if comparable with nation-wide ABMS data, it would be among the eleven highest annual precipitation totals from 1928–2011. Interestingly, the Tudway plantations and their surroundings appear not to have received the heavy rains experienced elsewhere, estate supervisors reporting predominantly dry weather throughout 1833–1834. By contrast, unusually high precipitation levels were recorded universally in 1837–1838. One mission diary noted:

"the quantity of rain which fell during the year was very remarkable, being much greater than anyone could remember in former years. . . and the whole island presented a fresh and luxuriant appearance. . . The attendance at church and school was, however, often thinned by the floods which poured down in such abundance" (PA, Vol. 15, p. 79, Gracehill station diary 1838).

## CPD

9, 1535–1564, 2013

### Antiguan rainfall variability, 1770–1890

A. J. Berland et al.

Title Page

Abstract

Introduction

Conclusions

References

Tables

Figures

◀

▶

◀

▶

Back

Close

Full Screen / Esc

Printer-friendly Version

Interactive Discussion



5 magistrate Robert Horstford commented:

10 of several feet..." (CO7/74, Report of R. Horstford, 30 September 1842).

20 have fallen during the last three months" (PA, Vol. 18, p. 40, Letter from A. Hamilton, 11 August 1846).

25 throughout autumn (CO7/86, Gov. Higginson to Earl Grey, 26 May 1847).

There was sustained above average rainfall from 1878–1881, with especially wet conditions in 1878–1879. Various missionaries echoed the remarks of Antigua’s chief medical officer that 1879 was a year “of unusual severity as regards the quantity of rain which fell” (CO152/138, Report of W. Edwards and A. Edwards, 9 April 1880).

## CPD

9, 1535–1564, 2013

### Antiguan rainfall variability, 1770–1890

A. J. Berland et al.

Title Page

## Abstract

## Introduction

## Conclusions

## References

## Tables

## Figures



▶

[Back](#)

Close

Full Screen / Esc

[Printer-friendly Version](#)

## Interactive Discussion





Conditions that year appear to have been consistently wet. The annual statement for Gracehill mission, for example, noted that Antigua had received an “abundance of rain... pretty evenly throughout the year” without “a single dry month” (PA, Vol. 31, p. 365, Gracehill report 1879). As in 1878–1879, periodical reports furnished most climate references in subsequent rain-years. Government returns for 1880 enumerated the infrastructural damage produced by “excessive” precipitation that year. Meanwhile, mission papers reported “fruitful seasons” throughout Antigua from July 1880 to mid-1881, with “heavy rains” at Cedarhall (PA, Vol. 32, p. 98, Annual Report July 1880–July 1881), and persistently wet weather in the remainder of the 1881 wet season.

## 6 Discussion and conclusions

This work represents the first archival investigation of long-term historical precipitation variability in the Lesser Antilles, and one of few in the Caribbean at large. Findings should be interpreted with consideration of the socio-economic context in which the consulted documentation was produced. The prosperity of all sectors of colonial Antiguan society was linked tightly with the success of the sugar industry. Sugarcane agriculture followed a continuous annual cycle timed around typical seasonal weather patterns, with planting staggered in the wettest months of June to November and canes harvested from January to June (Sheridan, 1974; Dyde, 2000). Although climatic conditions were, therefore, regularly commented upon generally, it is conceivable that meteorological conditions causing notable disruptions to this pattern were best documented. This may partly explain why more relatively dry episodes were identified than wet ones (Table 3); consistently wet weather, unless extreme or coinciding with harvest, would largely have allowed plantation agriculture to proceed in a normal manner and may have avoided extensive commentary. Furthermore, Antigua’s predominantly limestone geology and lack of permanent surface water features reduces the potential for major floods with profound societal impacts. Conversely, drought had immediately perceptible consequences for agro-economic productivity and water supplies.

## Antiguan rainfall variability, 1770–1890

A. J. Berland et al.

Title Page

Abstract

Introduction

Conclusions

References

Tables

Figures

◀

▶

◀

▶

Back

Close

Full Screen / Esc

Printer-friendly Version

Interactive Discussion





**Antiguan rainfall  
variability, 1770–1890**

A. J. Berland et al.

Title Page

Abstract

Introduction

Conclusions

References

Tables

Figures

I◀

▶I

◀

▶

Back

Close

Full Screen / Esc

Printer-friendly Version

Interactive Discussion



Another important consideration is the potential for observers to exaggerate the severity of, or give undue attention to, adverse weather during times of socio-economic breakdown. Such potential inaccuracies are inherent in historical climate research. Here, they have been accounted for through cross-comparison of multiple observations and careful reference to contextual information in the archives and historical scholarship. The dry episode of 1776–1782 merits particular attention, coinciding with the American Revolutionary Wars (1775–1783) and consequent trade embargo. These are recognised to have triggered an unprecedented subsistence crisis throughout the British Lesser Antilles (Sheridan, 1976; Dyde, 2000). Exogenous stresses on food supplies may have resulted in the documentation of episodes of rainfall scarcity that would otherwise have received little or no mention. This could account for the relatively high number of data points in this period (Fig. 3b). Nonetheless, recurrent direct descriptions of the duration of rainfall scarcity, water shortages and their impacts on crops provide substantial evidence of severe drought spells at the time.

Comparison of island-wide and central-eastern climate chronologies reveals largely good correspondence. As would be expected, this is particularly so when focusing on wet season variability in the latter. Classification counts (Table 3) suggest that the central-eastern Antiguan sources were particularly biased towards recording drier-than-normal conditions. The relatively limited potential for wet weather to disrupt sugar production – discussed above – may explain this. Another factor is the location of the studied estates in a part of the island characterised by lower average precipitation. Correspondents occasionally described the weather with reference to that experienced elsewhere in the island. It is possible that their writings may often have expressed meteorological conditions relative to what was perceived as normal in Antigua generally, without explicitly stating so.

Despite the methodological limitations highlighted, the documentary-derived reconstruction presented here corresponds well with two separate series of un-standardised instrumental data spanning 16–21 yr (Fig. 4). Findings afford separate annually- and seasonally-resolved chronologies of relative precipitation variations, respectively

**Antiguan rainfall  
variability, 1770–1890**

A. J. Berland et al.

Title Page

Abstract

Introduction

Conclusions

References

Tables

Figures

I◀

▶I

◀

▶

Back

Close

Full Screen / Esc

Printer-friendly Version

Interactive Discussion



covering 84 and 121 yr beyond the modern instrumental record, which are unique in the Caribbean. A total of 42 (25) rain-years of predominantly drier-than-normal (wetter-than-normal) conditions throughout Antigua were identified, the incidence of which is summarised by Fig. 3a. “Dry” or “very dry” classifications were assigned every 2.88 rain-years on average in the island-wide reconstruction. This is not completely divergent from the modern climatology of the ABMS, which defines “slight” to “severe” drought as the lowest 30 % of precipitation totals on record (i.e. occurring every ~ 3.33 yr). It is noteworthy that 3–5 successive years of drought, such as those identified in the 1770s, 1830s and 1870s, are also present in modern instrumental data.

Assessment of the wider palaeoclimatic significance of this study is hampered by the shortage of high-resolution reconstructions of rainfall variability in the Caribbean. No correspondence is evident between the Antiguan chronology and a document-based drought time series for the Yucatan Peninsula (Mendoza et al., 2007), which reveals phases of no drought in 1774–1799 and 1855–1880 and one of frequent droughts in 1800–1855. Similarly, comparison with rainfall measurements taken at Savanna-la-Mar, Jamaica, from 1760–1786 exhibits a lack of coherency (Fig. 6). Chenoweth (2003) asserts that low rainfall levels in this record for 1768–1771, as well as collocated temperature measurements and concurrent severe drought in Mexico, India and throughout Jamaica is suggestive of a warm ENSO event with global effects. Evidence of rainfall scarcity in Antigua in the rain-years 1769–1771 is consistent with this assertion, though no El Niño occurrence is documented in South American ENSO chronologies (Ortlieb, 2000). Preliminary comparisons have also been made between results for Antigua and other high resolution proxy climate records that are available for the circum-Caribbean (e.g. Kilbourne et al., 2008; Stahle et al., 2011), as well as indices of climatic variables such as ENSO and NAO (not shown). These demonstrate some periods of consistent behaviour (e.g. the late 1700s), but no clear relationships suggestive of straightforward correlations and simple climatological mechanisms. Such findings are, perhaps, unsurprising given the large distances between the locations studied, the scarcity of records of comparable resolution and the fundamental differences between

documentary records and palaeoclimatic proxies. Furthermore, the Caribbean is known to be influenced by the complex interaction of multiple independent drivers of annual to multi-decadal climate variability. The extent to which observed local precipitation variations will reflect any one of these remains uncertain. This paper has presented a novel dataset which, alongside other reconstructions of historical rainfall variability in the region, can be used for detailed investigations of such linkages in the future.

*Acknowledgements.* This research was funded by a three-year doctoral studentship provided by the Faculty of Social Sciences, University of Nottingham. Thanks go to James Lewis and Nicholas Nugent for help accessing historical rainfall data and maps, as well as the staff of the various archives visited throughout 2011 and 2012. The authors are especially grateful to the Austin family and Felicity Dunnett for providing accommodation while undertaking data collection.

## References

- ABMS [Antigua and Barbuda Meteorological Service]: Climate Data, available at: [www.antiguamet.com](http://www.antiguamet.com) (last access: 22 February 2013), 2013.
- Auchinleck, G. G.: The Rainfall of Antigua and Barbuda. Compiled from Available records, Antigua Sugar Association, St. John's, 1956.
- Chenoweth, M.: The 18th Century Climate of Jamaica: Derived from the Journals of Thomas Thistlewood, 1750–1786, American Philosophical Society, Philadelphia, 2003.
- Chenoweth, M.: A reassessment of historical Atlantic Basin tropical cyclone activity, 1700–1855, *Climatic Change*, 76, 169–240, 2006.
- Collins, J.: The Case of the Sugar Colonies, London, 1792.
- Dyde, B.: A History of Antigua: the Unsuspected Isle, Macmillan Education, London, 2000.
- Endfield, G. H.: Archival explorations of climate variability and social vulnerability in colonial Mexico, *Climatic Change*, 83, 9–38, 2007.
- Farrell, D., Trotman, A., and Cox, C.: Drought early warning and risk reduction: a case study of the Caribbean drought of 20–2010, UNISDR Global Assessment Report on Disaster Risk Reduction, Geneva, Switzerland, 2010.

CPD

9, 1535–1564, 2013

## Antiguan rainfall variability, 1770–1890

A. J. Berland et al.

Title Page

Abstract

Introduction

Conclusions

References

Tables

Figures

◀

▶

◀

▶

Back

Close

Full Screen / Esc

Printer-friendly Version

Interactive Discussion



**Antiguan rainfall  
variability, 1770–1890**

A. J. Berland et al.

Title Page

Abstract

Introduction

Conclusions

References

Tables

Figures

I◀

▶I

◀

▶

Back

Close

Full Screen / Esc

Printer-friendly Version

Interactive Discussion



- Gianni, A., Kushnir, Y., and Cane, M. A.: Interannual variability of Caribbean rainfall, ENSO, and the Atlantic Ocean. *J. Climate*, 13, 297–311, 2000.
- Gianni, A., Cane, M. A., and Kushnir, Y.: Interdecadal changes in the ENSO teleconnection to the Caribbean region and the North Atlantic Oscillation. *J. Climate*, 14, 2867–2879, 2001a.
- 5 Gianni, A., Kushnir, Y., and Cane, M. A.: Seasonality in the impact of ENSO and the North Atlantic High on Caribbean rainfall, *Phys. Chem. Earth*, 26, 143–147, 2001b.
- Hastenrath, S.: Variations in low-altitude circulation and extreme climatic events in the tropical Americas, *J. Atmos. Sci.*, 33, 202–215, 1976.
- 10 Kelso, C. and Vogel, C.: The climate of Namaqualand in the nineteenth century, *Climatic Change*, 83, 357–380, 2007.
- Kilbourne, K. H., Quinn, T. M., Webb, R., Guilderson, T., Nyberg, J., and Winter, A.: Paleoclimate proxy perspective on Caribbean climate since the year 1751: evidence of cooler temperatures and multidecadal variability, *Paleoceanography*, 23, PA3220, doi:10.1029/2008PA001598, 2008.
- 15 Lanaghan, [initials unknown]: *Antigua and the Antiguan: a Full Accounts fo the Colony and its Inhabitants from the Time of the Cribs to the Present Day, Interspersed with Anecdotes and Legends. Also, an Impartial View of Slavery and the Free Labour Systems; the Statistics of the Island, and Biographical Notices of the Principal Families*, Vol. I, Saunders and Otley, London, 1844.
- 20 Magrin, G., Gay-Garcia, C., Cruz-Choque, D., Giménez, J. C., Moreno, A. R., Nagy, G. J., Nobre, C., and Villamizar, A.: Latin America, in: *Climate Change 2007: Impacts, Adaptation and Vulnerability*, Contribution of Working Group II to the Fourth Assessment Report of the Intergovernmental Panel on Climate Change, edited by: Parry, M. L., Canziani, O. F., Palutikof, J. P., Van Der Linden, P. J., and Hansen, C. E., Cambridge University Press, Cambridge, 581–685, 2007.
- 25 Mendoza, B., García-Acosta, V., Velasco, V., Jáuregui, E., and Díaz-Sandoval, R.: Frequency and duration of historical droughts from the 16th to 19th centuries in the Mexican Maya lands, Yucatan Peninsula, *Climatic Change*, 83, 151–168, 2007.
- Mock, C.: Paleodroughts and society, in: *Encyclopedia of Quaternary Science*, edited by: Elias, S. A., Elsevier, Oxford, 1958–1964, 2007.
- 30 Nash, D. J. and Endfield, G. H.: A 19th century climate chronology for the Kalahari region of central southern Africa derived from missionary correspondence, *Int. J. Climatol.*, 22, 821–841, 2002.

**Antiguan rainfall  
variability, 1770–1890**

A. J. Berland et al.

Title Page

Abstract

Introduction

Conclusions

References

Tables

Figures

◀

▶

◀

▶

Back

Close

Full Screen / Esc

Printer-friendly Version

Interactive Discussion



Nash, D. J. and Grab, W.: “A sky of brass and burning winds”: documentary evidence of rainfall variability in the Kingdom of Lesotho, Southern Africa, 1824–1900, *Climatic Change*, 101, 617–653, 2010.

Nicholson, T.: An essay on yellow fever. Comprising the history of that disease, as it appeared in the island of Antigua in the years 1835, 1839 and 1842, with an appendix continuing the history to 1853, London, 1866.

Oliver, V. L.: The History of the Island of Antigua, one of the Leeward Caribbees in the West Indies, from the First Settlement in 1635 to the Present Time, Vol. I, Mitchell and Hughes, London, 1894.

Ortlieb, L.: The documented historical record of El Niño events in Peru: an update of the Quinn record (sixteenth through nineteenth centuries), in: *El Niño and the Southern Oscillation, Multiscale Variability and Global and Regional Impacts*, edited by: Diaz, H. F., and Markgraf, V., Cambridge University Press, Cambridge, 207–295, 2000.

SFG [Society for the Furtherance of the Gospel]: Retrospect of the History of the Mission of the Brethren's Church in Antigua, for the Past Hundred Years, William Tyler, London, 1856.

Sheridan, R. B.: Sugar and Slavery: an Economic History of the British West Indies, 1623–1775, Hopkins University Press, Baltimore, 1974.

Sheridan, R. B.: The crisis of slave subsistence in the British West Indies during and after the American revolution, *William Mary Quart.*, 33, 615–641, 1976.

Stahle, D. W., Burnette, D. J., Villanueva-Diaz, J., Heim, R. R., Fye, F. K., Cerano-Paredes, J., Acuña-Soto, R., and Cleaveland, M. K.: Pacific and Atlantic Influences on Mesoamerican Climate over the Past Millennium. *Clim. Dynam.*, 39, 1431–1446, 2011.

Sturge, J. and Harvey, T.: The West Indies in 1837. Being the Journal of a Visit to Antigua, Montserrat, Dominica, St. Lucia, Barbados, and Jamaica. Undertaken for the Purpose of Ascertaining the Actual Condition of the Negro Population of Those Islands, Hamilton, Adams, & Co., London, 1838.

Taylor, M. and Alfaro, E.: Climate of Central America and the Caribbean, in: *Encyclopedia of World Climatology*, edited by: Oliver, J. E., Springer, Dordrecht, 183–191, 2005.

Young, W.: A tour through the several island of Barbadoes, St. Vincent, Antigua, Tobago, and Grenada, in the years 1791 and 1792, in: *An Historical Survey of the Island of Saint Domingo Together with an Account of the Maroon Negroes in the Island of Jamaica; and a History of the War in the West Indies*, in 1793, and 1794, edited by: Edwards, B., London, 259–301, 1801.

**Antiguan rainfall  
variability, 1770–1890**

A. J. Berland et al.

Title Page

Abstract

Introduction

Conclusions

References

Tables

Figures

I◀

▶I

◀

▶

Back

Close

Full Screen / Esc

Printer-friendly Version

Interactive Discussion

**Table 1.** Details of archival sources consulted and referencing codes used henceforth.

Archive	Sources consulted and referencing codes
British Library, London	Microfilm copies of unpublished papers relating to the Antiguan estates of the Codrington Family, 18th–19th centuries. Includes correspondence, accounts and miscellaneous documents (series COD/C, COD/A and COD/E respectively).
Somerset Archive and Records Office, Taunton	Unpublished book of letters from various correspondents in Antigua to Sir Clement Tudway, 1759–84 (DD/TD/15/6); type-written transcripts of letters and monthly journals relating to the Tudway Family's Antiguan estates, 1768–1858 (T/PH/swd series).
National Archives, London	Unpublished correspondence sent from the governor of Antigua to government officials in London, 18th–19th centuries (series CO7 and CO152); annual “Blue Books” of statistics produced by the colonial administration from 1821 (series CO10 and CO157).
Moravian Church Archive, London	Unpublished letters from Moravian missionaries in Antigua, 1783–1818 (OL series); published “Periodical Accounts” of the Moravians’ overseas work, including copies, extracts and syntheses of original letters from 1790 (PA series).

**Antiguan rainfall  
variability, 1770–1890**

A. J. Berland et al.

Title Page

Abstract

Introduction

Conclusions

References

Tables

Figures

I◀

▶I

◀

▶

Back

Close

Full Screen / Esc

Printer-friendly Version

Interactive Discussion

**Table 2.** Examples of statements characteristic of the five classifications assigned to each rain-year.

Category	Illustrative quote
Very wet	“The quantity of rain which fell during the year was very remarkable, being much greater than anyone could remember in former years. . . The attendance at church and school was often thinned by the floods which poured down in such abundance” (PA Vol. 15 p. 79, Gracehill station diary 1838).
Wet	“We have had much rain during the last five months in Antigua, which has been a great blessing to the island. There is at present the prospect of a very large crop” (PA Vol. 20 p. 422, letter from G. Westerby, 29 Dec 1852).
Normal	“This Island remains perfectly healthy, the weather seasonable and the Crop in the best possible State” (CO7/7, Gov. D’Urban to Earl Bathurst, 15 Jan 1821).
Dry	“The island throughout its extent requires abundant and heavy rains. Fortunately showers have been frequent, and have prevented the plants from becoming absolutely parched, but as yet the crop is by no means safe. The weather has been for many months hot and dry. . .” (CO7/68, W. Walker to Gov. Macphail, 24 Jul 1841).
Very dry	“This year’s crop has been nearly destroyed from the severest Drought that was ever known in this Island, & ye want of water is now so very great in many places. . . yt if we are soon relieved by plentiful showers, the consequences must be very shocking” (DD/TD/15/6, S. Elliot to C. Tudway, 29 Apr 1779).

**Antiguan rainfall  
variability, 1770–1890**

A. J. Berland et al.

**Table 3.** Classification frequencies for island-wide and central-eastern chronologies.

Category	Island-wide data	Central-eastern data	
		Dry season	Wet season
Very wet	4	2	4
Wet	21	4	17
Normal	53*	18	23
Dry	30	27	17
Very dry	12	12	17
Unclassified	1	22	
Assumed normal	33		

\*Includes both documented and assumed classifications.

Title Page

Abstract

Introduction

Conclusions

References

Tables

Figures

I◀

▶I

◀

▶

Back

Close

Full Screen / Esc

Printer-friendly Version

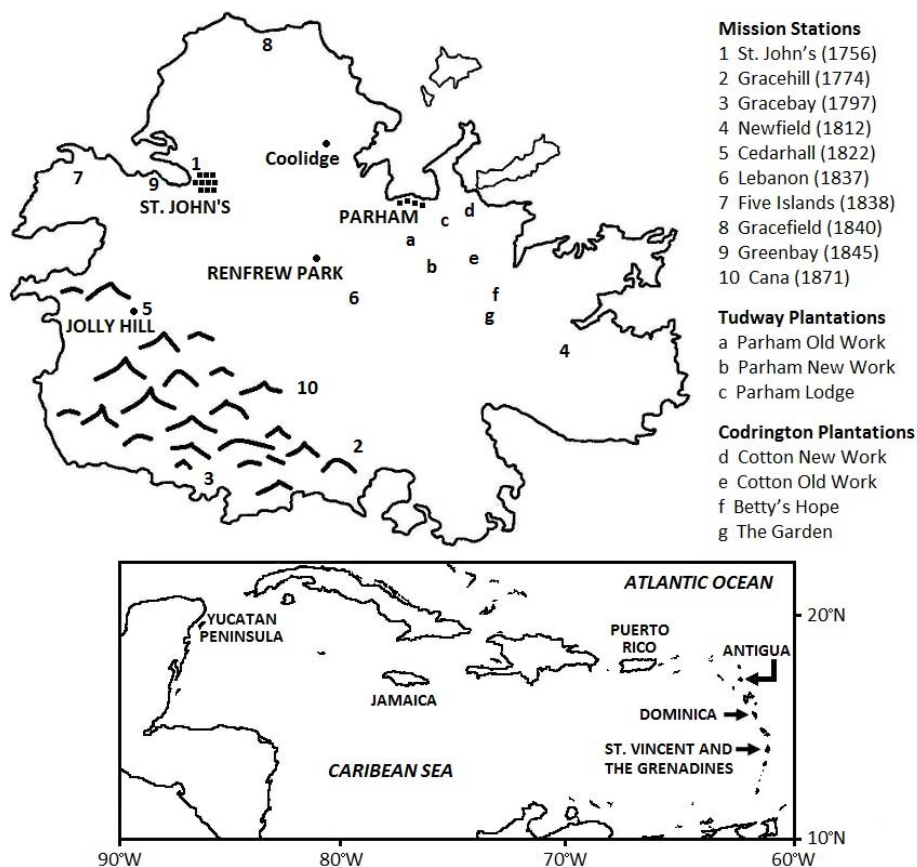
Interactive Discussion





# Antiguan rainfall variability, 1770–1890

A. J. Berland et al.



**Fig. 1.** Map displaying locations mentioned in the text. Dates of mission station establishment shown in brackets.

Title Page

Abstract

Introduction

Conclusions

References

Tables

Figures

◀

▶

◀

▶

Back

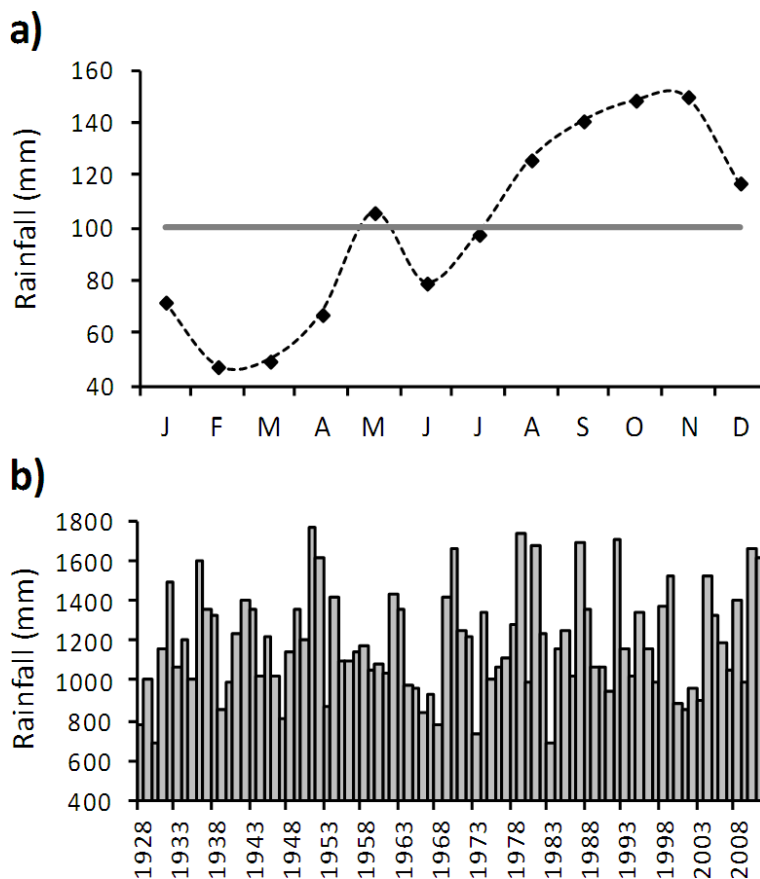
Close

Full Screen / Esc

Printer-friendly Version

Interactive Discussion

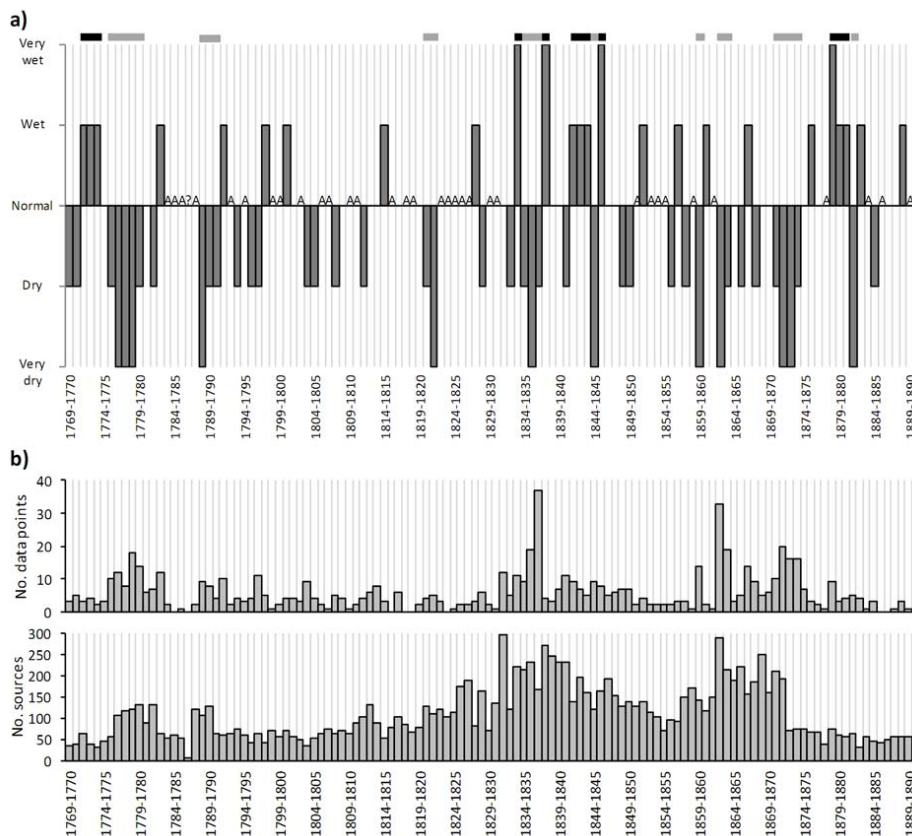




**Fig. 2. (a)** Mean monthly rainfall derived from national data, 1928–2011. Solid grey line represents average of monthly mean values. **(b)** National annual rainfall totals, 1929–2011. Data courtesy of ABMS.

# Antiguan rainfall variability, 1770–1890

A. J. Berland et al.



**Fig. 3.** (a) Document-derived chronology of predominant rainfall conditions throughout Antigua, 1769–1770 to 1889–1890. A and ? denote assumed “normal” and unclassified rain-years respectively. Major dry (wet) phases highlighted in grey (black) at top of chart. (b) Number of data points and documents available for each rain-year.

Title Page

Abstract

Introduction

Conclusions

References

Tables

Figures

◀

▶

◀

▶

Back

Close

Full Screen / Esc

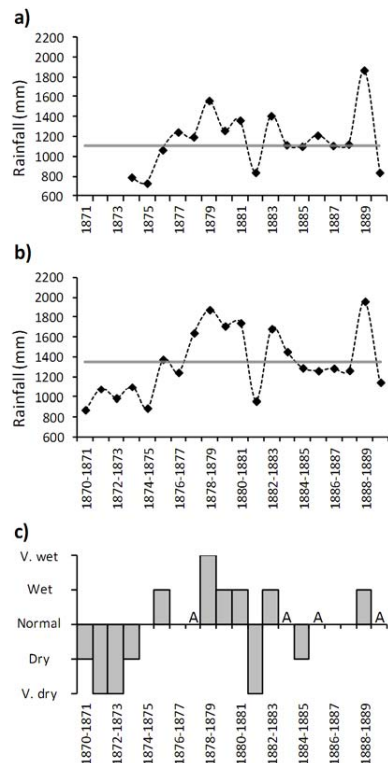
Printer-friendly Version

Interactive Discussion



# Antiguan rainfall variability, 1770–1890

A. J. Berland et al.



**Fig. 4.** (a) Instrumental data for Antigua, 1874 to 1890, averaged from multiple measurements by Auchinleck (1956). Black diamonds display annual totals for corresponding calendar years, grey line displays annual mean for calendar years 1874–1949. (b) Instrumental rainfall data for St. John's, 1870–1871 to 1889–1890, from Oliver (1894), CO157/2, CO157/3 and CO157/4. Black diamonds indicate totals for each rain-year, grey line represents annual mean. (c) Documentary-derived chronology of average rainfall conditions throughout Antigua, rain-years 1870–1871 to 1889–1890. A denotes assumed “normal” classification.

Title Page

Abstract

Introduction

Conclusions

References

Tables

Figures

◀

▶

◀

▶

Back

Close

Full Screen / Esc

Printer-friendly Version

Interactive Discussion



Antiguan rainfall  
variability, 1770–1890

A. J. Berland et al.

Title Page

Abstract

Introduction

Conclusions

References

Tables

Figures

◀

▶

◀

▶

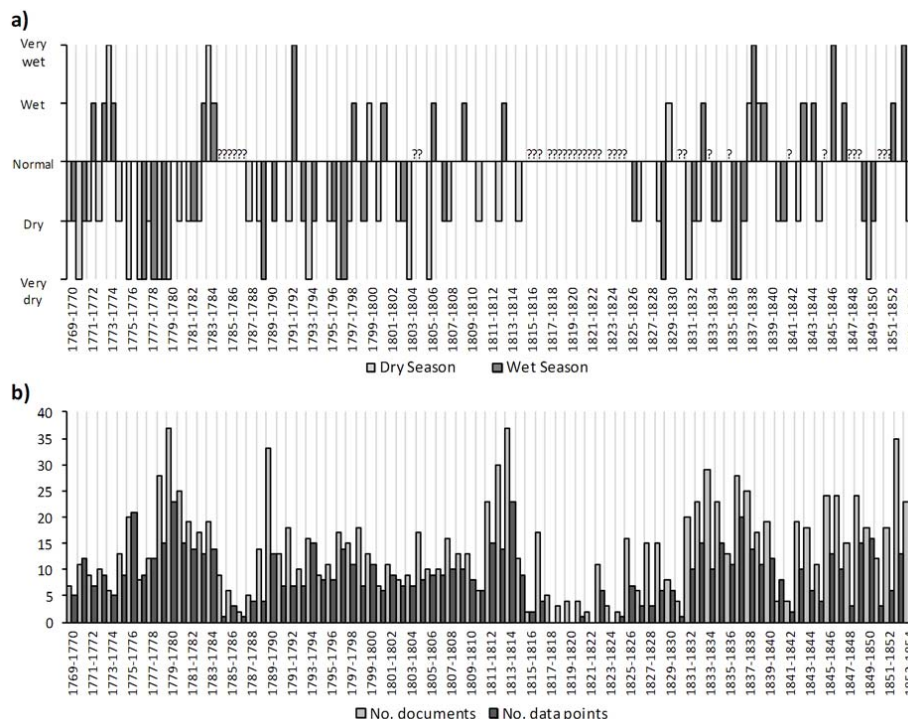
Back

Close

Full Screen / Esc

Printer-friendly Version

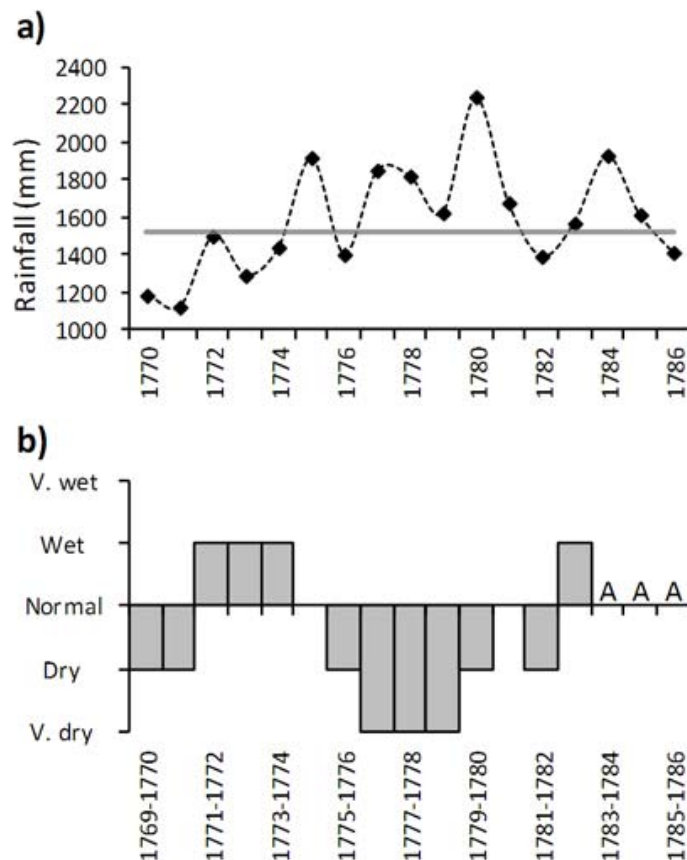
Interactive Discussion



**Fig. 5.** (a) Document-derived chronology of predominant rainfall conditions experienced at Tudway and Codrington estates in central-eastern Antigua. ? denotes unclassified rain-years. (b) Number of documents and data points available for each rain-year.

# Antiguan rainfall variability, 1770–1890

A. J. Berland et al.



**Fig. 6. (a)** Annual rainfall totals calculated from daily measurements taken at Savanna-la-Mar, western Jamaica, calendar years 1770–1786 (after Chenoweth, 2003). Solid grey line represents mean of annual totals, 1761–1786. **(b)** Documentary-derived chronology of average rainfall conditions throughout Antigua, rain-years 1769–1770 to 1785–1786. A denotes assumed “normal” classification.

Title Page

Abstract

Introduction

Conclusions

References

Tables

Figures

◀

▶

◀

▶

Back

Close

Full Screen / Esc

Printer-friendly Version

Interactive Discussion