Clim. Past, 18, 961–973, 2022 https://doi.org/10.5194/cp-18-961-2022 © Author(s) 2022. This work is distributed under the Creative Commons Attribution 4.0 License.





Pliocene evolution of the tropical Atlantic thermocline depth

Carolien M. H. van der Weijst¹, Josse Winkelhorst¹, Wesley de Nooijer¹, Anna von der Heydt², Gert-Jan Reichart^{1,3}, Francesca Sangiorgi¹, and Appy Sluijs¹

¹Department of Earth Sciences, Utrecht University, 3584 CB Utrecht, the Netherlands

²Department of Physics, Utrecht University, 3584 CC Utrecht, the Netherlands

Correspondence: Carolien M. H. van der Weijst (c.m.h.vanderweijst@uu.nl)

Received: 11 June 2021 - Discussion started: 18 June 2021

Revised: 2 December 2021 - Accepted: 25 January 2022 - Published: 2 May 2022

Abstract. It has been hypothesized that global temperature trends are tightly linked to tropical thermocline depth, and that thermocline shoaling played a crucial role in the intensification of late Pliocene Northern Hemisphere glaciation. The Pliocene thermocline evolution in the Pacific Ocean is well documented and supports this hypothesis, but thermocline records from the tropical Atlantic Ocean are limited. We present new planktonic foraminiferal Mg/Ca, δ^{18} O, and δ^{13} C records from the late Pliocene interval at Ocean Drilling Program Site 959 in the Eastern Equatorial Atlantic (EEA), which we use to reconstruct ocean temperatures and relative changes in salinity and thermocline depth. Data were generated using surface-dwelling Globigerinoides ruber and subsurface-dwelling Neogloboquadrina dutertrei. Reduced gradients between the surface and subsurface records indicate deepening of the EEA thermocline at the end of the mid-Piacenzian Warm Period (mPWP; ~3.3-3.0 Ma). We connect our late Pliocene records to previously published early Pliocene δ^{18} O data from Site 959 and compare these to the Site 1000 in the Caribbean Sea. Over the course of the Pliocene, thermocline changes in the EEA and Caribbean Sea follow similar patterns, with prominent step-wise thermocline deepening between ~ 5.5 and $4.0\,\mathrm{Ma}$ and gradual shoaling up to the mPWP, followed by minor deepening at the end of the mPWP. The tropical thermocline depth evolution of the tropical Atlantic differs from the Pacific, which is characterized by gradual basin-wide shoaling across the Pliocene. These results potentially challenge the hypothesized link between tropical thermocline depth and global climate. The mechanisms behind the periodically divergent Pacific and Atlantic thermocline movements remain speculative. We suggest that they are related to basin geometry and

heterogenous temperature evolutions in regions from where thermocline waters are sourced. A positive feedback loop between source region temperature and tropical cyclone activity may have amplified tropical thermocline adjustments.

1 Introduction

The Pliocene (5.33–2.58 Ma) is the most recent geological epoch with substantially higher greenhouse gas concentrations (de la Vega et al., 2020; Martínez-Botí et al., 2015; Stap et al., 2016) and elevated global surface temperatures (Brierley et al., 2009; Dowsett et al., 2016; McClymont et al., 2020) compared to preindustrial times. This makes it an interesting interval to study for its potential analogies with our future climate (Burke et al., 2018). Typical features of the warm Pliocene ocean are the poleward expansion of the tropical warm pools and a reduction of the zonal sea surface temperature (SST) gradient in the Pacific (Brierley et al., 2009; Dekens et al., 2008; Fedorov et al., 2013). Another key feature of the Pliocene ocean is the deep tropical Pacific thermocline that gradually shoaled towards the end of the Pliocene (Dekens et al., 2007; Ford et al., 2012, 2015; Steph et al., 2010), while the meridional and zonal SST gradient steepened (Fedorov et al., 2015). It has been suggested that this shoaling reached a critical threshold around 3 Ma and played an important role in the onset of Northern Hemisphere glaciation (Fedorov et al., 2006; Philander and Fedorov, 2003; Steph et al., 2010). Moreover, because there is general coherence between Pliocene changes in meridional, zonal, and vertical (i.e., thermocline depth) temperature gradients in the Pacific, Fedorov et al. (2015) suggested

³NIOZ Royal Netherlands Institute for Sea Research, 1797 SZ 't Horntje, the Netherlands

that these temperature gradients are somehow mechanistically linked.

Interestingly, while the thermocline shoaled across the tropical Pacific, $\delta^{18}O$ and Mg/Ca records of planktic foraminifera show that the Caribbean thermocline deepened during the early Pliocene (Steph et al., 2010). This was interpreted by Steph et al. (2010) as a local phenomenon. However, early Pliocene $\delta^{18}O$ records from the Eastern Equatorial Atlantic (EEA) also show a thermocline deepening (Norris, 1998). This suggests that the entire tropical Atlantic may have had a different early Pliocene thermocline evolution from the Pacific. If so, the link between tropical thermocline depth and Pliocene global temperature trends may need to be reconsidered. Late Pliocene thermocline records from the EEA are currently unavailable, yet necessary for a complete evaluation of Pliocene tropical thermocline depth evolution in a context of global climate changes.

We present the first records of late Pliocene thermocline depth variability in the EEA. We generated δ^{18} O, δ^{13} C, and Mg/Ca records on surface-dwelling *Globigerinoides ruber* and subsurface-dwelling *Neogloboquadrina dutertrei* from Ocean Drilling Program (ODP) Site 959 sediments. We use the offsets between these records to infer changes in thermocline and nutricline depth and relative salinity changes. We evaluate our new records against previously published thermocline depth records from the Atlantic and Pacific to evaluate global patterns of thermocline depth changes across the Pliocene.

2 Methods

Site and modern oceanographic setting

We used sediments recovered at ODP Site 959 during Leg 159 in the Gulf of Guinea at \sim 160 km offshore Ghana and Ivory Coast (3.62° N, 2.73° W; 2090 m depth; Mascle et al., 1996, Fig. 1). At present, this region is characterized by a shallow thermocline compared to the west Atlantic (Fig. 2). Surface ocean circulation at Site 959 is characterized by the eastward-flowing geostrophic Guinea Current that originates from the North Equatorial Counter Current and the Canary Current (Fig. 1). The thermal structure of the local water column varies seasonally in response to monsoon-induced changes in upwelling intensity (Fig. 1b). In West Africa, the intertropical convergence zone (ITCZ) shifts from 5-10° N in February to 15–20° N in August, which forces strong southwesterly monsoonal winds over the Gulf of Guinea in boreal summer (Gu and Adler, 2004). A major upwelling event occurs along the northern coast in summer, which is likely forced by a combination of local wind stress, wind-induced eastward-propagating Kelvin waves, and intensification of the Guinea Current (Djakouré et al., 2017; Verstraete, 1992), which together raise the thermocline. A shorter and weaker coastal upwelling event typically occurs in winter (Wiafe and Nyadjro, 2015). South of Site 959, upwelling occurs at the Equator in response to equatorial divergence and along the African west coast due to persistent Ekman pumping (Bakun and Nelson, 1991; Fig. 1).

2.2 Thermocline depth reconstructions

The thermocline is typically defined as the depth at which the vertical temperature change is at its steepest. This depth can be approximated with the 20 °C isotherm in the modern ocean, which is typically done in modeling studies, but different isotherms may be more appropriate in warmer climates (e.g., von der Heydt and Dijkstra, 2011). A common approach for qualitative reconstructions of past thermocline depth variability is by paired tracing of surface ocean and shallow subsurface ocean conditions. We trace surface ocean conditions with Globigerinoides ruber and subsurface conditions with Neogloboquadrina dutertrei, which typically reside in the upper ocean and at thermocline depths respectively (Anand et al., 2003; Rebotim et al., 2017; Steph et al., 2009). Figure 3 conceptually shows how thermocline depth determines tracer offsets between surface and subsurface dwellers (Δsurface-subsurface). We use foraminiferal Δ surface–subsurface $\delta^{18}O$, Mg/Ca, and $\delta^{13}C$ (hereafter $\Delta \delta^{18}$ O, $\Delta Mg/Ca$ and $\Delta \delta^{13}$ C) to trace changes in thermocline and nutricline depth, and paired $\Delta \delta^{18}O-\Delta Mg/Ca$ to trace relative salinity changes.

2.3 Stable isotope analysis

Samples were taken at 5–20 cm intervals from cores 959C-5H and 959C-6H between 35.77 and 48.73 revised meters composite depth (rMCD; splice by Vallé et al., 2016). The studied interval of nannofossil or foraminifer ooze (Mascle et al., 1996) was dated using oxygen isotope stratigraphy (van der Weijst et al., 2020) and spans 3.5–2.8 Ma. The preservation of planktonic foraminifera in the Pliocene of 959 is generally very good; a large proportion of the tests have a "glassy" appearance, and *G. ruber* often still has spines around its aperture (Fig. S1 in the Supplement). These features suggest that diagenetic calcite overgrowth, dissolution, and recrystallization are minimal (Edgar et al., 2015).

For each measurement, 50–60 foraminiferal tests (*G. ruber* white s.s. and *N. dutertrei*) were picked from the 250–355 µm size fraction. Cleaning of *G. ruber* was performed at Utrecht University and that of *N. dutertrei* at the Royal Netherlands Institute for Sea Research (NIOZ) following slightly different protocols to remove clay and coccoliths. After gently crushing the tests between two glass plates, *G. ruber* was ultrasonically cleaned with ethanol and rinsed with distilled water. Crushed tests of *N. dutertrei* were ultrasonically cleaned three times with methanol, two times with hot (95 °C) 1 % NaOH/H₂O₂ solution, and rinsed with Milli-Q in between each step. Stable isotope analyses were performed at Utrecht University on a Thermo Finnigan GasBench-II carbonate preparation device coupled to

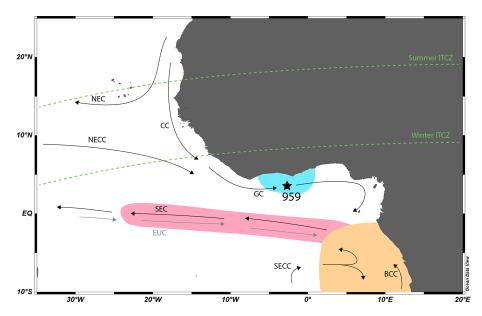


Figure 1. General surface currents and upwelling areas in the Eastern Equatorial Atlantic. Blue shading: coastal upwelling in boreal summer; pink shading: equatorial upwelling; orange shading: permanent coastal upwelling. NEC: North Equatorial Current; NECC: North Equatorial Counter Current; CC: Canary Current; GC: Guinea Current; SEC: South Equatorial Current; EUC: Equatorial Undercurrent; SECC: South Equatorial Counter Current; BCC: Benguela Coastal Current. Green stippled lines mark the annual range of the Intertropical Convergence Zone (ITCZ). Figure after Norris (1998), Wagner (1998), and Wiafe and Nyadjro (2015). Map generated with Ocean Data View (Schlitzer, 2019).

a Thermo Finnigan Delta-V mass spectrometer. The international IAEA-CO-1 standard was measured to calibrate to the Vienna Pee Dee Belemnite (VPDB) and the in-house NAXOS standard to correct for drift and track analytical precision, which was better than 0.1% for both carbon and oxygen isotopes.

2.4 Mg/Ca analysis and calibration

Sediment samples were wet-sieved with tap water and dried overnight at a low temperature. Per sample, between 20 and 60 specimens of the surface-dwelling G. ruber (white, s.s.) and the thermocline-dwelling N. dutertrei were picked form the 250–355 µm size fraction and cleaned following the protocol of Barker et al. (2003). Tests were gently crushed between two glass plates and ultrasonically treated with methanol (3 \times), hot 1 % NaOH/H₂O₂ solution at 95 °C (2 \times), $0.001 \,\mathrm{M}$ HNO₃ (1×), and rinsed with Milli-Q in between each step. Trace element analyses were performed at the Royal Netherlands Institute for Sea Research (NIOZ) on an Element-2 ICP-MS. Note that the four M2 samples (identified by peak benthic δ^{18} O; van der Weijst et al., 2020) were also used in a separate analysis for which a large quantity of carbonate was needed. For this reason, specimens of G. ruber from samples 959C/6H-2/102-104, 959C/6H-2/107-109, 959C/6H-2/112-114, and 959C/6H-2/117-119 were combined into a "M2 bulk sample", and only 959C/6H-2/102-104 could also be analyzed separately. We calculate ocean temperatures using Mg/Ca values (mmol/mol).

Ambient seawater temperature is typically the dominant control on the ratio of magnesium to calcium in foraminiferal shells (e.g., Hönisch et al., 2013; Tierney and Malevich, 2019). At present, there is no standard approach to calibrate Mg/Ca to temperature, which complicates site-to-site comparisons (McClymont et al., 2020). However, there is general consensus that calibrating Mg/Ca from fossil foraminifera to paleotemperature requires corrections for preferential removal of Mg over Ca during dissolution of calcite in the water column and sediment (Dekens et al., 2002; Regenberg et al., 2006) and the effect of the changing Mg/Ca of seawater (Mg/Ca_{sw}) on geological timescales in relation to rates of oceanic crust production (Hardie, 1996). Moreover, most calibrations assume a constant partitioning coefficient (D_{Mg}) at a given temperature, i.e., a linear relationship between Mg/Ca_{sw} and calcite Mg/Ca (Mg/Ca_{calcite}), but experiments suggest that D_{Mg} changes in response to Mg/Ca_{sw} (De Nooijer et al., 2017; Evans et al., 2016; Evans and Müller, 2012; Ries, 2004). To improve calibrations, species-specific D_{Mg} sensitivities and past Mg/Ca_{sw} need better constraints.

Here, we apply a constant Pliocene Mg/Ca_{sw} correction to the species-specific core top calibrations from Dekens et al. (2002), in which a constant partitioning coefficient is assumed, and a dissolution correction is embedded based on

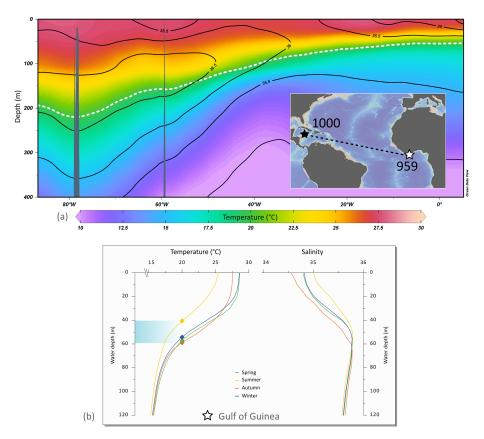


Figure 2. (a) Upper ocean temperature (shaded contours; Locarnini et al., 2013) and salinity (black contours; Zweng et al., 2013) profiles across the black stippled line (see map) between Site 1000 and Site 959. The white stippled line shows the $20\,^{\circ}$ C isotherm depth. Cross section generated with Ocean Data View (Schlitzer, 2020). (b) Seasonal vertical temperature and salinity profiles in the Gulf of Guinea $(2.5\,^{\circ}$ N, $3.5\,^{\circ}$ W; Locarnini et al., 2013; Zweng et al., 2013). Symbols (left panel) mark the $20\,^{\circ}$ C isotherm depth, which varies seasonally between ~ 40 –60 m.

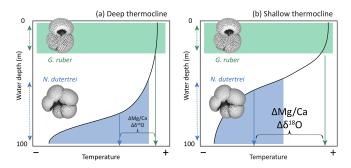


Figure 3. Conceptual manifestation of the thermocline depth as a $\Delta \, \mathrm{Mg/Ca} \, \Delta \delta^{18} \mathrm{O}$ signal. Depth differentiation of the *G. ruber* and *N. dutertrei* habitats (stippled arrows) on a vertical temperature gradient (black line) sets a $\delta^{18} \mathrm{O}$ and Mg/Ca offset in exported foraminiferal tests (solid arrows). The magnitude of this offset changes in response to thermocline shoaling and deepening.

species, ocean basin, and core depth:

$$Mg/Ca(calcite) = B \cdot \frac{Past Mg/Ca_{sw}}{Present Mg/Ca_{sw}} \cdot e^{A(T-C \cdot core \ depth)}. \tag{1}$$

The slope (A) is 0.09 for *G. ruber* and 0.08 for *N. dutertrei*, the intersect (B) is 0.38 for *G. ruber* and 0.60 for *N. dutertrei*, and the dissolution parameter (*C*) is 0.61 for *G. ruber* and 2.8 for *N. dutertrei* (Dekens et al., 2002). The present-day Mg/Ca_{sw} is 5.2 mmol mol⁻¹, and we use the Pliocene estimate of 4.3 mmol mol⁻¹ (Evans et al., 2016). The core depth at Site 959 is 2.09 km. Note that *G. ruber* is calibrated to SST and *N. dutertrei* to 50 m depth subsurface temperature respectively (Dekens et al., 2002).

3 Results

Late Pliocene Mg/Ca SST estimates from surface-dwelling G. ruber vary between 26.5 and 29.0 °C and Mg/Ca subsurface temperatures from N. dutertrei between 21.0 and 25.4 °C (Fig. 4). Surface δ^{18} O varies largely between -2.18%0 and -1.31%0 and subsurface δ^{18} O between -1.19%0 and -0.14%0. Surface δ^{18} O and Mg/Ca barely show a long-term trend, although both record distinct cooling during the M2 glacial and peak temperatures during the KM3 interglacial. Subsurface δ^{18} O and Mg/Ca both show a

warming trend following the M2 glacial, although it is more gradual in Mg/Ca-SubST than in δ^{18} O-SubST. Surface and subsurface δ^{13} C values vary between 0.91%–2.13%0 and 0.56%–1.45%0 respectively. Both show an increasing trend in the older part of the interval, and abruptly drop around KM3. In the younger part of the interval, surface δ^{13} C remains stable, while subsurface δ^{13} C increases.

The Δ surface–subsurface Mg/Ca, δ^{18} O, and δ^{13} C records (Fig. 4) follow a similar trend towards smaller offsets. Both Δ Mg/Ca and $\Delta\delta^{18}$ O signal a vertical temperature gradient decrease from ~ 5.0 to 3.5 °C. The $\Delta\delta^{18}$ O record decreases after the M2 glacial, thereby leading the Δ Mg/Ca and $\Delta\delta^{13}$ C decrease around the KM3 interglacial by ~ 150 kyr. Moreover, $\Delta\delta^{18}$ O stabilizes in the younger part of the interval, while Δ Mg/Ca and $\Delta\delta^{13}$ C continue to decrease.

4 Discussion

4.1 Late Pliocene thermocline, nutricline, and salinity changes in the Eastern Equatorial Atlantic

The decreasing surface–subsurface Mg/Ca and δ^{18} O gradients between 3.3 and 2.8 Ma at Site 959 reflect thermocline deepening in the Eastern Equatorial Atlantic (Fig. 4). These decreasing vertical gradients are driven by a gradual warming trend in the subsurface ocean: *G. ruber* surface ocean Mg/Ca and δ^{18} O records remain stable across the interval, whereas the *N. dutertrei* subsurface records show an increase in Mg/Ca and decrease in δ^{18} O following the M2 glacial. Crude δ^{18} O-based temperature estimates calculated with the linear Shackleton (1974) calibration have similar values and amplitude of variation as the Mg/Ca estimates, but the decreasing $\Delta\delta^{18}$ O trend leads decreasing Δ Mg/Ca (Fig. 4).

Besides analytical and calibration errors, several confounding factors limit the use of $\Delta\delta^{18}O$ and $\Delta Mg/Ca$ as quantitative proxies for thermocline depth, including vertical migration of foraminifera in the water column (e.g., Steph et al., 2009), variability in the mass and/or preservation of the high- $\delta^{18}O$ and low-Mg/Ca secondary calcite crust that *N. dutertrei* precipitates at the end of its life cycle (Jonkers et al., 2012; Steinhardt et al., 2015), seawater carbon chemistry (Spero et al., 1997), and light intensity (Spero and Michael, 1987). Moreover, a discrepancy is observed in depth habitat ranges of planktonic species based on tows versus those reconstructed based on their $\delta^{18}O$ values in core tops (Rebotim et al., 2017). Crucially, however, $\Delta\delta^{18}O$ and $\Delta Mg/Ca$ perform well in predicting larger thermocline patterns in the tropical Atlantic (Anand et al., 2003; Steph et al., 2009).

In addition to ambient temperature, calcite $\delta^{18}O$ is determined by local seawater $\delta^{18}O(\delta w)$, which is in turn tightly linked to salinity (Bigg and Rohling, 2000). Recently, Dämmer et al. (2020) advised against using coupled Mg/Ca– $\delta^{18}O$ data for salinity reconstructions, because cumulative uncertainties from aforementioned confounding factors are too large to reliably reconstruct measured δw . We are therefore

reluctant to calculate absolute salinities with our Pliocene data. However, these uncertainties are mostly relevant when applying this method quantitatively to discrete samples. To reduce these uncertainties, we use a semi-quantitative approach to assess regional long-term salinity trends by calculating the relative vertical salinity gradient (Δ salinity) from the discrepancy between $\Delta Mg/Ca$ and $\Delta \delta^{18}O$ (Fig. 5). We assume that $\Delta Mg/Ca$ best approaches $\Delta temperature$, despite the salinity effect on Mg/Ca (Gray et al., 2018; Hönisch et al., 2013), and that the residual $\Delta \delta^{18}$ O is explained by salinity changes. Note that the intersects of the $\Delta Mg/Ca$ and $\Delta \delta^{18}$ O temperature reconstructions in Fig. 5 may not correspond to a vertical salinity gradient of 0 due to uncertainties in both the δ^{18} O paleotemperature and the Mg/Ca calibrations. Rather, the intercepts indicate an unknown baseline Δ salinity to which the rest of the record can be compared.

The magnitude of variability in the Δ salinity record is strongly affected by the assumption of the δw -salinity (S) slope (Fig. 5). In the modern tropical Pacific, the δ w–S slope varies with a factor > 3 (0.09% -0.32%) per salinity unit) between across the equatorial Pacific, because the precipitationforced isotopic "amount effect" (lower δw with higher tropical precipitation rates) is stronger in the western than eastern Pacific (Conroy et al., 2017). In the tropical Atlantic, however, slopes of 0.11% per salinity unit (Craig and Gordon, 1965) and 0.15% per salinity unit (LeGrande and Schmidt, 2006) have been reported for the tropical Atlantic region, but the zonal variability of the δw -S relationship is poorly documented. Using the slope provided by Craig and Gordon (1965; 0.11% per salinity unit), we calculate that Δsalinity was reduced by ~ 2 salinity units during the mid-Piacenzian Warm Period (mPWP; 3.264-3.025 Ma) compared to the bordering intervals (Fig. 5). At present, the vertical salinity gradient is ~ 1 in the Gulf of Guinea (Fig. 1b), suggesting that the Pliocene baseline salinity gradient was stronger than at present and/or that the δw -S slope was steeper. A doubling of the assumed tropical Atlantic δ w–S slope (0.22%) per salinity unit) is needed to solve the Δ salinity peak to the modern gradient of ~ 1 . It falls within range of modern tropical Pacific slopes and may be realistic for the interglacial Pliocene Atlantic, which was characterized by intensified monsoonal precipitation over West Africa (Haywood et al., 2020).

In the absence of major circulation changes, the $\Delta\delta^{13}$ C record mainly reflects changes in the biological carbon pump and nutricline depth, which in the modern tropical ocean is tightly coupled to thermocline depth (Wilson and Adamec, 2002). We here consider coupled thermocline and nutricline deepening to be the most likely explanation for the observed synchronous changes in $\Delta Mg/Ca$ and $\Delta\delta^{13}C$ around KM3. The relative lead of the $\Delta\delta^{18}O$ decrease may be explained by subsurface freshening (i.e., deepening of the halocline, Fig. 2b) in response to increased precipitation rates during the mPWP. This implies that $\Delta Mg/Ca$ may outperform $\Delta\delta^{18}O$ as a proxy for thermocline depth, but salinity

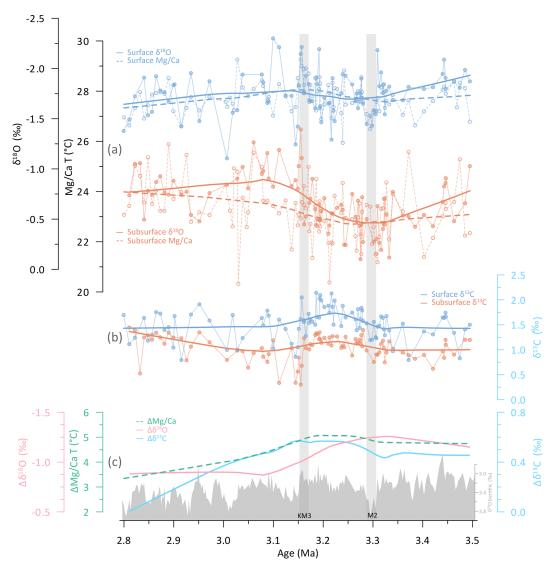


Figure 4. (a) Surface (*G. ruber*; blue) and subsurface (*N. dutertrei*; orange) δ^{18} O and Mg/Ca temperature. (b) Surface (*G. ruber*; green) and subsurface (*N. dutertrei*; pink) δ^{13} C records. Bold lines in (a) and (b) were smoothed with a LOESS moving regression model using a span of 0.5 in PAST software (Hammer et al., 2001). (c) Δ surface–subsurface offsets from (a) and (b) with Site 959 benthic δ^{18} O record (van der Weijst et al., 2020) as grey silhouette for reference. Vertical bands indicate the M2 glacial and KM3 interglacial stage. Note that planktic δ^{18} O and temperature axes are evenly scaled according to the δ^{18} O-T relationship of Shackleton (1974).

changes would have to be strong in order to fully obscure the thermocline depth signal in the $\Delta\delta^{18}O$ record. Despite temporarily increased precipitation during the mPWP, the net Δ temperature estimates from $\Delta\delta^{18}O$ and Δ Mg/Ca are equal between 3.5 and 2.8 Ma.

4.2 Dissimilar evolutions of the tropical Atlantic and Pacific thermocline

Our results show that the Eastern Equatorial Atlantic thermocline and nutricline deepened following the warmest mPWP interglacials, while SST and deep ocean records show global cooling (Herbert et al., 2016; Lisiecki and Raymo, 2005).

Late Pliocene thermocline and nutricline changes are similar at Site 959 in the Eastern Equatorial Atlantic and Site 1000 in the western tropical Atlantic (Fig. 5), indicating that tropical thermocline deepening occurred across the entire basin. To further explore global patterns of Pliocene tropical thermocline movements, we connect our new Site 959 δ^{18} O data to the early Pliocene records of Norris (1998) in Fig. 6. Across the Pliocene, thermocline depth evolution was similar in the Eastern Equatorial Atlantic and Caribbean Sea (Fig. 6). The late Pliocene $\sim 0.4\% o \Delta \delta^{18}$ O decrease at Site 959 and Site 1000 is relatively small compared to the fluctuations in the latest Miocene and early Pliocene (Fig. 6). Both sites show a net $\sim 1.5\% o \Delta \delta^{18}$ O decrease between 5.5 and 4.0 Ma, indi-

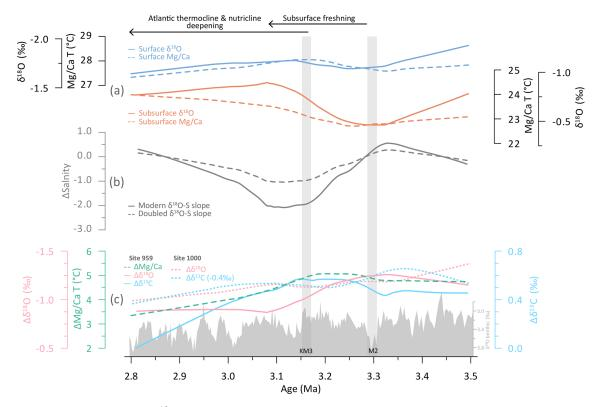


Figure 5. (a) Smoothed Mg/Ca and δ^{18} O records from Site 959. (b) Relative magnitude of the salinity gradient between surface and subsurface, calculated by deconvolving Δ surface–subsurface δ^{18} O and Mg/Ca, and assuming a modern tropical Atlantic δ^{18} O-S slope (0.11‰ per salinity unit; solid line) and a doubled slope (dashed line). (c) LOESS smoothed (span of 0.5 in PAST software, Hammer et al., 2001) thermocline and nutricline tracers from Site 959 (as in Fig. 4c) and Site 1000 in the Caribbean Sea (stippled lines, data from Steph, 2005). Site 1000 $\Delta\delta^{13}$ C was steeper than at Site 959 and was corrected with -0.4% to aid visual comparison.

cating significant thermocline deepening. This is followed by an interval of moderate thermocline shoaling, before deepening again in the late Pliocene. With the exception of the late Pliocene interval at Site 1241 (Fig. 6), tropical Pacific proxy records reflect overall Pliocene thermocline shoaling (Ford et al., 2012, 2015; LaRiviere et al., 2012; Steph et al., 2006b, 2010). Although changes in $\Delta \delta^{18}$ O may not always be proportional to vertical movement of the thermocline (see Sect. 4.1), the early Pliocene fluctuations in the Atlantic records are appreciably larger than the long-term shifts towards lower $\Delta \delta^{18}$ O values in the Pacific (Fig. 6). This suggests that the tropical Atlantic thermocline underwent major changes during the early Pliocene, which were not paralleled in magnitude by late Pliocene changes in the Atlantic or by any Pliocene thermocline change in the Pacific.

It was suggested by Fedorov et al. (2015) that global temperature trends are tightly linked to tropical thermocline depth and that thermocline shoaling played a crucial role in the onset of Northern Hemisphere glaciations around 3 Ma (Fedorov et al., 2006). Heat that is gained in the tropics must be balanced by heat loss at high latitudes, and because more heat can be gained by an ocean with a shallow thermocline, tropical thermocline shoaling should lead to surface ocean

cooling at high latitudes (Boccaletti et al., 2004; Fedorov et al., 2006; Philander and Fedorov, 2003). While this theory is supported by the majority of the Pacific thermocline records (Ford et al., 2012, 2015; LaRiviere et al., 2012; Steph et al., 2006b, 2010), it appears to be inconsistent with basinwide deepening of the tropical Atlantic thermocline (Fig. 6). The link between ocean SST gradients, tropical thermocline depth, and ocean heat transport may be different in the Atlantic and Pacific oceans, because the asymmetric geometry of the Atlantic basin leads to a different pattern of tropical thermocline ventilation (Harper, 2000). Also, Atlantic Meridional Overturning Circulation (AMOC) leads to northward ocean heat transport in both hemispheres, in contrast to the Pacific Ocean (Forget and Ferreira, 2019). However, because the tropical Pacific is larger than the tropical Atlantic, Pacific thermocline shoaling may have been sufficient to balance heat loss at high latitudes, even if partly counteracted by Atlantic thermocline deepening.

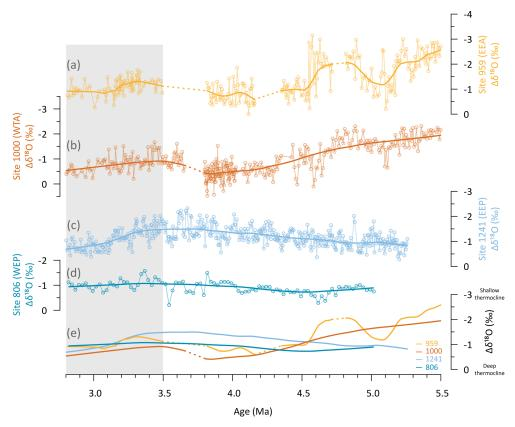


Figure 6. Compilation of tropical $\Delta\delta^{18}$ O data. (a) Eastern Equatorial Atlantic (EEA) Site 959 (this study and Norris, 1998). (b) Western Tropical Atlantic (WTA) Site 1000 (Steph, 2005, and Steph et al., 2006a). (c) Eastern Equatorial Pacific (EEP) Site 1241 (Steph et al., 2006b). (d) Western Equatorial Pacific (WEP) Site 806 (LaRiviere et al., 2012). (e) LOESS smoothed records (span of 0.5 in PAST software; Hammer et al., 2001). Surface *Trilobatus sacculifer* records were corrected with +0.33% to *G. ruber* based on their offset in the modern ocean (Steph et al., 2009). Blue square marks late Pliocene interval covered in Figs. 4 and 5.

4.3 Controls on Pliocene thermocline changes

4.3.1 Central American Seaway closure

It has been hypothesized that Central American Seaway (CAS) closure played a major role in the global tropical thermocline depth (Steph et al., 2010; Zhang et al., 2012). In this scenario, salt transport to the North Atlantic increased as a consequence of reduced inflow of relatively fresh Pacific surface waters, which in model simulations promotes the production of NADW (Lunt et al., 2007; Sepulchre et al., 2014; Steph et al., 2010; Zhang et al., 2012). Steph et al. (2010) reasoned that an increased volume of NADW was associated with a greater volume of the "cold water sphere", which raised the tropical thermocline everywhere except for the Caribbean region. There, reduced inflow of cold Pacific waters caused the thermocline to deepen locally. However, our study shows that tropical thermocline deepening occurred across the basin (Fig. 6). Even if CAS closure had promoted NADW production and/or AMOC strength, it is not clear how this, in turn, would have affected tropical thermocline depth, as both negative (Lopes dos Santos et al., 2010) and positive (Venancio et al., 2018) relationships between thermocline depth and AMOC strength have been inferred from proxy data. Moreover, it is unclear if CAS closure could have had an opposite effect on tropical Atlantic and Pacific thermocline depths, as this conflicts with modeling studies (Steph et al., 2010). A dominant role of CAS closure in shaping the tropical thermocline evolution in the Atlantic and Pacific basins is not consistently supported by data and models. Future work could be aimed at modeling the spatial extent of the region where the inflow of cold Pacific waters is reduced in response to CAS closure. Moreover, it is vital to constrain the chronology of CAS closure (Montes et al., 2015; O'Dea et al., 2016) and determine during which intervals this process might have had extensive and long-lasting oceanographic effects (Molnar, 2008; Sepulchre et al., 2014).

4.3.2 Source region SSTs and tropical cyclones

Tropical thermocline waters are sourced from midlatitude surface waters (Harper, 2000). It has therefore been suggested that extratropical cooling contributed to the Pliocene shoaling of the tropical Pacific thermocline (Ford et al., 2012,

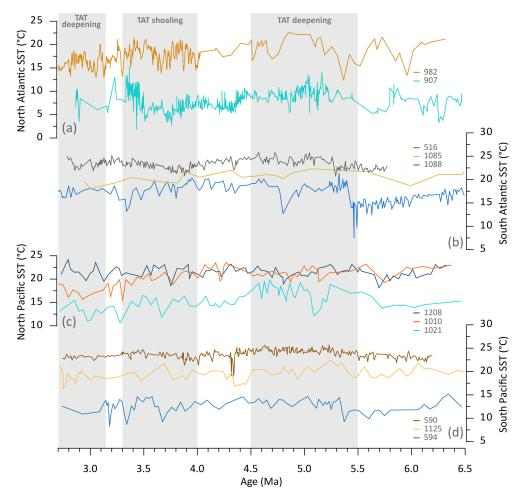


Figure 7. Regionally sorted midlatitude temperature records. (a) North Atlantic; (b) South Atlantic; (c) North Pacific; (d) South Atlantic. The records from Site 590 and 516 are Mg/Ca-based (*T. sacculifer*) from Karas et al. (2017); all other records are $U_{37}^{k'}$ temperature records from the Herbert et al. (2016) compilation.

2015). During the early Pliocene, midlatitude SSTs were indeed generally higher than preindustrial (Brierley et al., 2009). However, Pliocene midlatitude temperature evolutions were regionally variable (Herbert et al., 2016; Karas et al., 2017), with a notable asymmetry between the Northern and Southern Hemisphere (Pontes et al., 2020). At present, Pacific thermocline waters are sourced from midlatitude surface waters in both the Northern and Southern Hemisphere, whereas in the Atlantic, the thermocline is predominantly sourced from the Southern Hemisphere as a consequence of the asymmetric basin geometry (Harper, 2000). Midlatitude SST records from potential Pacific tropical thermocline source regions predominantly register cooling between 5.5 and 2.8 Ma. In contrast, South Atlantic Site 1088 registers warming during the latest Miocene-early Pliocene, and during the mPWP (Fig. 7), in tandem with tropical Atlantic thermocline deepening. However, South Atlantic cooling between ~ 4.5 and 3.5 Ma (Fig. 7) is not mirrored by thermocline shoaling, suggesting that source region SST was not likely the only driver of tropical Atlantic thermocline depth.

Tropical thermocline depth is also affected by cyclone activity, which, in turn, is linked to the latitudinal SST gradient in a positive feedback mechanism (Fedorov et al., 2010). In other words, source region SSTs are potentially relevant to tropical thermocline dynamics in terms of both stand-alone trends, and in the context of distant SST trends. Tropical cyclones force vertical mixing in the upper ocean, which deepens the tropical thermocline (Bueti et al., 2014; Jansen et al., 2010). Tropical cyclone activity was higher in the early Pliocene than at present, especially in the Pacific (Fedorov et al., 2010). Gradually increasing zonal and meridional SST gradients (Fedorov et al., 2015) would have promoted stronger Walker and Hadley circulation, thereby reducing tropical cyclone activity and raising the tropical thermocline (Brierley et al., 2009; Fedorov et al., 2010). The Pacific underwent a stronger reduction in tropical cyclone activity than the Atlantic (Fedorov et al., 2010), which may be linked to the contrasting evolution of the Pacific and Atlantic tropical thermocline depth. This feedback mechanism between midlatitude temperatures and tropical cyclone activity could further be explored in relationship to tropical thermocline depth. The hypothesized link should be tested in model simulations and could additionally be supported or refuted by better proxy records from midlatitudes.

5 Conclusions

Our new Mg/Ca, δ^{18} O, and δ^{13} C records from Site 959 indicate late Pliocene thermocline and nutricline deepening in the Eastern Equatorial Atlantic, starting at the end of the mPWP. A temporal discrepancy between $\Delta \delta^{18}O$ and $\Delta Mg/Ca$ can be explained by a transient reduction of the vertical salinity gradient in response to intensification of west African monsoonal precipitation during the mPWP. Tropical thermocline deepening occurred across the Atlantic basin, as is indicated by a nearly identical $\Delta \delta^{18}$ O record at Site 1000 in the Caribbean Sea. This seems inconsistent with the hypothesis that Pliocene global cooling was linked to tropical thermocline shoaling, as observed in the Pacific, although Atlantic thermocline adjustments may have had less of an effect on the global heat budget because the Atlantic basin is smaller. The mechanisms driving Pliocene thermocline changes are currently speculative. In climate models, Central American Seaway closure leads to global thermocline shoaling, but during most of the early and late Pliocene, opposite changes occurred in the tropical Atlantic and Pacific thermoclines. We therefore suggest further exploring alternative mechanisms, such as source water temperature forcing in the Southern Ocean in combination with tropical cyclone activity. Due to basin morphology, tropical Atlantic thermocline waters are sourced from the Southern Hemisphere, whereas both hemispheres feed the tropical thermocline waters in the Pacific. Asymmetric Northern and Southern Hemisphere temperature trends may therefore have contributed to the differences in Atlantic and Pacific thermocline depth changes. A positive feedback loop between meridional SST gradients and tropical cyclones may have amplified vertical thermocline movements.

Data availability. New Site 959 data are available as a supplement to this paper and will be uploaded to the PANGAEA online data repository upon publication.

Supplement. The supplement related to this article is available online at: https://doi.org/10.5194/cp-18-961-2022-supplement.

Author contributions. The study was designed and the paper drafted by CMHvdW. Data was generated by CMHvdW, JW and

WdN. AvdH, GJR, FS and AS contributed to data interpretation, scientific discussion and writing the final paper.

Competing interests. The contact author has declared that neither they nor their co-authors have any competing interests.

Disclaimer. Publisher's note: Copernicus Publications remains neutral with regard to jurisdictional claims in published maps and institutional affiliations.

Acknowledgements. We thank the International Ocean Discovery Program and the predecessors for samples and data as well as Arnold van Dijk (UU), Cindy Remijnse-Schrader (UU), Wim Boer (NIOZ), and Geert-Jan Brummer (NIOZ) for technical support and advice. We are also grateful to editor Luc Beaufort (Cerege) and two anonymous reviewers for constructive criticism on an earlier draft of this work.

Financial support. This work was carried out under the program of the Netherlands Earth System Science Centre (NESSC; grant no. 024.002.001), financially supported by the Ministry of Education, Culture and Science (OCW). Appy Sluijs has been supported by the European Research Council for consolidator grant no. 771497.

Review statement. This paper was edited by Luc Beaufort and reviewed by two anonymous referees.

References

Anand, P., Elderfield, H., and Conte, M. H.: Calibration of Mg/Ca thermometry in planktonic foraminifera from a sediment trap time series, Paleoceanography, 18, 1050, https://doi.org/10.1029/2002PA000846, 2003.

Bakun, A. and Nelson, C. S.: The Seasonal Cycle of Wind-Stress Curl in Subtropical Eastern Boundary Current Regions, J. Phys. Oceanogr., 21, 1815–1834, https://doi.org/10.1175/1520-0485(1991)021<1815:TSCOWS>2.0.CO;2, 1991.

Barker, S., Greaves, M., and Elderfield, H.: A study of cleaning procedures used for foraminiferal Mg/Ca paleothermometry, Geochem. Geophy. Geosy., 4, 1–20, https://doi.org/10.1029/2003GC000559, 2003.

Bigg, G. R. and Rohling, E. J.: An oxygen isotope data set for marine waters, J. Geophys. Res., 105, 8527–8535, https://doi.org/10.1029/2000JC900005, 2000.

Boccaletti, G., Pacanowski, R. C., Philander, S. G. H., and Fedorov, A. V.: The thermal structure of the Upper Ocean, J. Phys. Oceanogr., 34, 888–902, https://doi.org/10.1175/1520-0485(2004)034<0888:TTSOTU>2.0.CO;2, 2004.

Brierley, C. M., Fedorov, A. V., Liu, Z., Herbert, T. D., Lawrence, K. T., and Lariviere, J. P.: Greatly expanded tropical warm pool and weakened Hadley circulation in the early Pliocene, Science, 323, 1714–1718, https://doi.org/10.1126/science.1167625, 2009.

- Bueti, M. R., Ginis, I., Rothstein, L. M., and Griffies, S. M.: Tropical cyclone-induced thermocline warming and its regional and global impacts, J. Climate, 27, 6978–6999, https://doi.org/10.1175/JCLI-D-14-00152.1, 2014.
- Burke, K. D., Williams, J. W., Chandler, M. A., Haywood, A. M., Lunt, D. J., and Otto-Bliesner, B. L.: Pliocene and Eocene provide best analogs for near-future climates, P. Natl. Acad. Sci. USA, 115, 13288–13293, https://doi.org/10.1073/pnas.1809600115, 2018.
- Conroy, J. L., Thompson, D. M., Cobb, K. M., Noone, D., Rea, S., and LeGrande, A. N.: Spatiotemporal variability in the δ^{18} O-salinity relationship of seawater across the tropical Pacific Ocean, Paleoceanography, 32, 484–497, https://doi.org/10.1002/2016PA003073, 2017.
- Craig, H. and Gordon, L. I.: Deuterium and oxygen-18 variations in the ocean and marine atmosphere, in: Stable isotopes in oceanographic studies and paleotemperatures, edited by: Tongiorgi, E., Proceedings, Spoleto, Italy, 26–30 July 1965, Consiglio Nazionale delle Ricerche, Laboratorio de Geologia Nucleare, Pisa, Italy, 9–130, 1965.
- Dämmer, L. K., de Nooijer, L., van Sebille, E., Haak, J. G., and Reichart, G.-J.: Evaluation of oxygen isotopes and trace elements in planktonic foraminifera from the Mediterranean Sea as recorders of seawater oxygen isotopes and salinity, Clim. Past, 16, 2401–2414, https://doi.org/10.5194/cp-16-2401-20200, 2020.
- Dekens, P. S., Lea, D. W., Pak, D. K., and Spero, H. J.: Core top calibration of Mg/Ca in tropical foraminifera: Refining paleotemperature estimation, Geochem. Geophy. Geosy., 3, 1–29, https://doi.org/10.1029/2001GC000200, 2002.
- Dekens, P. S., Ravelo, A. C., and McCarthy, M. D.: Warm upwelling regions in the Pliocene warm period, Paleoceanography, 22, PA3211, https://doi.org/10.1029/2006PA001394, 2007.
- Dekens, P. S., Ravelo, A. C., McCarthy, M. D., and Edwards, C. A.: A 5 million year comparison of Mg/Ca and alkenone paleothermometers, Geochem. Geophy. Geosy., 9, Q10001, https://doi.org/10.1029/2007GC001931, 2008.
- de la Vega, E., Chalk, T. B., Wilson, P. A., Bysani, R. P., and Foster, G. L.: Atmospheric CO₂ during the Mid-Piacenzian Warm Period and the M2 glaciation, Sci. Rep., 10, 11002, https://doi.org/10.1038/s41598-020-67154-8, 2020.
- De Nooijer, L. J., Van Dijk, I., Toyofuku, T., and Reichart, G. J.: The impacts of seawater Mg/Ca and temperature on element incorporation in benthic foraminiferal calcite, Geochem. Geophy. Geosy., 18, 3617–3630, https://doi.org/10.1002/2017GC007183, 2017.
- Djakouré, S., Penven, P., Bourlès, B., Koné, V., and Veitch, J.: Respective roles of the Guinea current and local winds on the coastal upwelling in the northern Gulf of Guinea, J. Phys. Oceanogr., 47, 1367–1387, https://doi.org/10.1175/JPO-D-16-0126.1, 2017.
- Dowsett, H., Dolan, A., Rowley, D., Moucha, R., Forte, A. M., Mitrovica, J. X., Pound, M., Salzmann, U., Robinson, M., Chandler, M., Foley, K., and Haywood, A.: The PRISM4 (mid-Piacenzian) paleoenvironmental reconstruction, Clim. Past, 12, 1519–1538, https://doi.org/10.5194/cp-12-1519-2016, 2016.
- Edgar, K. M., Anagnostou, E., Pearson, P. N., and Foster, G. L.: Assessing the impact of diagenesis on δ^{11} B, δ^{13} C, δ^{18} O, Sr/Ca and B/Ca values in fossil planktic

- foraminiferal calcite, Geochim. Cosmochim. Ac., 166, 189–209, https://doi.org/10.1016/j.gca.2015.06.018, 2015.
- Evans, D. and Müller, W.: Deep time foraminifera Mg/Ca paleothermometry: Nonlinear correction for secular change in seawater Mg/Ca, Paleoceanography, 27, PA4205, https://doi.org/10.1029/2012PA002315, 2012.
- Evans, D., Brierley, C. M., Raymo, M. E., Erez, J., and Müller, W.: Planktic foraminifera shell chemistry response to seawater chemistry: Pliocene–Pleistocene seawater Mg/Ca, temperature and sea level change, Earth Planet. Sc. Lett., 438, 139–148, https://doi.org/10.1016/j.epsl.2016.01.013, 2016.
- Fedorov, A. V., Dekens, P. S., McCarthy, M., Ravelo, A. C., DeMenocal, P. B., Barreiro, M., Pacanowski, R. C., and Philander, S. G.: The Pliocene Paradox (Mechanisms for a Permanent El Nino), Science, 312, 1485–1489, https://doi.org/10.1126/science.1122666, 2006.
- Fedorov, A. V., Brierley, C. M., and Emanuel, K.: Tropical cyclones and permanent El Niño in the early Pliocene epoch, Nature, 463, 1066–1070, https://doi.org/10.1038/nature08831, 2010.
- Fedorov, A. V., Brierley, C. M., Lawrence, K. T., Liu, Z., Dekens, P. S., and Ravelo, A. C.: Patterns and mechanisms of early Pliocene warmth, Nature, 496, 43–49, https://doi.org/10.1038/nature12003, 2013.
- Fedorov, A. V., Burls, N. J., Lawrence, K. T., and Peterson, L. C.: Tightly linked zonal and meridional sea surface temperature gradients over the past five million years, Nat. Geosci., 8, 975–980, https://doi.org/10.1038/ngeo2577, 2015.
- Ford, H. L., Ravelo, A. C., and Hovan, S.: A deep Eastern Equatorial Pacific thermocline during the early Pliocene warm period, Earth Planet. Sc. Lett., 355–356, 152–161, https://doi.org/10.1016/j.epsl.2012.08.027, 2012.
- Ford, H. L., Ravelo, A. C., Dekens, P. S., Lariviere, J. P., and Wara, M. W.: The evolution of the equatorial thermocline and the early Pliocene El Padre mean state, Geophys. Res. Lett., 42, 4878–4887, https://doi.org/10.1002/2015GL064215, 2015.
- Forget, G. and Ferreira, D.: Global ocean heat transport dominated by heat export from the tropical Pacific, Nat. Geosci., 12, 351–354, https://doi.org/10.1038/s41561-019-0333-7, 2019.
- Gray, W. R., Weldeab, S., Lea, D. W., Rosenthal, Y., Gruber, N., Donner, B., and Fischer, G.: The effects of temperature, salinity, and the carbonate system on Mg/Ca in Globigerinoides ruber (white): A global sediment trap calibration, Earth Planet. Sc. Lett., 482, 607–620, https://doi.org/10.1016/j.epsl.2017.11.026, 2018.
- Gu, G. and Adler, R. F.: Seasonal evolution and variability associated with the West African monsoon system, J. Climate, 17, 3364–3377, https://doi.org/10.1175/1520-0442(2004)017<3364:SEAVAW>2.0.CO;2, 2004.
- Hammer, Ø., Harper, D. A., and Ryan, P. D.: PAST: Paleontological statistics software package for education and data analysis, Palaeontol. Electron., 4, 9 pp., 2001.
- Hardie, L. A.: Secular variation in seawater chemistry: An explanation for the coupled secular variation in the mineralogies of marine limestones and potash evaporites over the past 600 m.y., Geology, 24, 279–283, https://doi.org/10.1130/0091-7613(1996)024<0279:SVISCA>2.3.CO;2, 1996.
- Harper, S.: Thermocline ventilation and pathways of tropical-subtropical water mass exchange, Tellus A, 52, 330–345, https://doi.org/10.3402/tellusa.v52i3.12269, 2000.

- Haywood, A. M., Tindall, J. C., Dowsett, H. J., Dolan, A. M., Foley, K. M., Hunter, S. J., Hill, D. J., Chan, W.-L., Abe-Ouchi, A., Stepanek, C., Lohmann, G., Chandan, D., Peltier, W. R., Tan, N., Contoux, C., Ramstein, G., Li, X., Zhang, Z., Guo, C., Nisancioglu, K. H., Zhang, Q., Li, Q., Kamae, Y., Chandler, M. A., Sohl, L. E., Otto-Bliesner, B. L., Feng, R., Brady, E. C., von der Heydt, A. S., Baatsen, M. L. J., and Lunt, D. J.: The Pliocene Model Intercomparison Project Phase 2: large-scale climate features and climate sensitivity, Clim. Past, 16, 2095–2123, https://doi.org/10.5194/cp-16-2095-2020, 2020.
- Herbert, T. D., Lawrence, K. T., Tzanova, A., Peterson, L. C., Caballero-Gill, R., and Kelly, C. S.: Late Miocene global cooling and the rise of modern ecosystems, Nat. Geosci., 9, 843–847, https://doi.org/10.1038/ngeo2813, 2016.
- Hönisch, B., Allen, K. A., Lea, D. W., Spero, H. J., Eggins, S. M., Arbuszewski, J., deMenocal, P., Rosenthal, Y., Russell, A. D., and Elderfield, H.: The influence of salinity on Mg/Ca in planktic foraminifers – Evidence from cultures, core-top sediments and complementary δ¹⁸O, Geochim. Cosmochim. Ac., 121, 196– 213, https://doi.org/10.1016/j.gca.2013.07.028, 2013.
- Jansen, M. F., Ferrari, R., and Mooring, T. A.: Seasonal versus permanent thermocline warming by tropical cyclones, Geophys. Res. Lett., 37, L03602, https://doi.org/10.1029/2009gl041808, 2010.
- Jonkers, L., de Nooijer, L. J., Reichart, G.-J., Zahn, R., and Brummer, G.-J. A.: Encrustation and trace element composition of *Neogloboquadrina dutertrei* assessed from single chamber analyses – implications for paleotemperature estimates, Biogeosciences, 9, 4851–4860, https://doi.org/10.5194/bg-9-4851-2012, 2012.
- Karas, C., Nürnberg, D., Bahr, A., Groeneveld, J., Herrle, J. O., Tiedemann, R., and DeMenocal, P. B.: Pliocene oceanic seaways and global climate, Sci. Rep., 7, 39842, https://doi.org/10.1038/srep39842, 2017.
- LaRiviere, J. P. Ravelo, A. C., Crimmins, A., Dekens, P. S., Ford, H. L., Lyle, M., and Wara, M. W.: Late Miocene decoupling of oceanic warmth and atmospheric carbon dioxide forcing, Nature, 486, 97–100, https://doi.org/10.1038/nature11200, 2012.
- LeGrande, A. N. and Schmidt, G. A.: Global gridded data set of the oxygen isotopic composition in seawater, Geophys. Res. Lett., 33, L12604, https://doi.org/10.1029/2006GL026011, 2006.
- Lisiecki, L. E. and Raymo, M. E.: A Pliocene-Pleistocene stack of 57 globally distributed benthic δ^{18} O records, Paleoceanography, 20, PA1003, https://doi.org/10.1029/2004PA001071, 2005.
- Locarnini, R. A., Mishonov, A. V., Antonov, J. I., Boyer, T. P., Garcia, H. E., Baranova, O. K., Zweng, M. M., Paver, C. R., Reagan, J. R., Johnson, D. R., Hamilton, M., and Seidov, D.: World Ocean Atlas 2013, Volume 1: Temperature, edited by: Levitus, S., NOAA Atlas NESDIS, 73, 40 pp., 2013.
- Lopes dos Santos, R. A., Prange, M., Castañeda, I. S., Schefuß, E., Mulitza, S., Schulz, M., Niedermeyer, E. M., Sinninghe Damsté, J. S., and Schouten, S.: Glacial-interglacial variability in Atlantic meridional overturning circulation and thermocline adjustments in the tropical North Atlantic, Earth Planet. Sc. Lett., 300, 407– 414, https://doi.org/10.1016/j.epsl.2010.10.030, 2010.
- Lunt, D. J., Valdes, P. J., Haywood, A. M., and Rutt, I. C.: Closure of the Panama Seaway during the Pliocene: implications for climate and Northern Hemisphere glaciation, Clim. Dynam., 30, 1–18, https://doi.org/10.1007/s00382-007-0265-6, 2007.

- Martínez-Botí, M. A., Foster, G. L., Chalk, T. B., Rohling, E. J., Sexton, P. F., Lunt, D. J., Pancost, R. D., Badger, M. P. S., and Schmidt, D. N.: Plio-Pleistocene climate sensitivity evaluated using high-resolution CO₂ records, Nature, 518, 49–54, https://doi.org/10.1038/nature14145, 2015.
- Mascle, J., Lohmann, G., Clift, P. D., and Shipboard Scientific Party: Site 959, in: Proc. ODP, College Station, TX (Ocean Drilling Program), Initial Reports, 159, 65–150, https://doi.org/10.2973/odp.proc.ir.159.1996, 1996.
- McClymont, E. L., Ford, H. L., Ho, S. L., Tindall, J. C., Haywood, A. M., Alonso-Garcia, M., Bailey, I., Berke, M. A., Littler, K., Patterson, M. O., Petrick, B., Peterse, F., Ravelo, A. C., Risebrobakken, B., De Schepper, S., Swann, G. E. A., Thirumalai, K., Tierney, J. E., van der Weijst, C., White, S., Abe-Ouchi, A., Baatsen, M. L. J., Brady, E. C., Chan, W.-L., Chandan, D., Feng, R., Guo, C., von der Heydt, A. S., Hunter, S., Li, X., Lohmann, G., Nisancioglu, K. H., Otto-Bliesner, B. L., Peltier, W. R., Stepanek, C., and Zhang, Z.: Lessons from a high-CO₂ world: an ocean view from ~ 3 million years ago, Clim. Past, 16, 1599–1615, https://doi.org/10.5194/cp-16-1599-2020, 2020.
- Molnar, P.: Closing of the Central American Seaway and the ice age: A critical review, Paleoceanography, 23, PA2201, https://doi.org/10.1029/2007PA001574, 2008.
- Montes, C., Cardona, A., Jaramillo, C., Pardo, A., Silva, J. C., Valencia, V., Ayala, C., Pérez-Angel, L. C., Rodriguez-Parra, L. A., Ramirez, V., and Niño, H.: Middle Miocene closure of the Central American Seaway, Science, 348, 226–229, https://doi.org/10.1126/science.aaa2815, 2015.
- Norris, R. D.: Miocene-Pliocene surface-water hydrography of the eastern equatorial Atlantic, in: Proceedings of the Ocean Drilling Program, edited by: Mascle, J., Lohmann, G. P., and Moullade, M., College Station, TX (Ocean Drilling Program), Scientific Results, 159, 539–555, 1998.
- O'Dea, A., Lessios, H. A., Coates, A. G., Eytan, R. I., Restrepo-Moreno, S. A., Cione, A. L., Collins, L. S., De Queiroz, A., Farris, D. W., Norris, R. D., Stallard, R. F., Woodburne, M. O., Aguilera, O., Aubry, M. P., Berggren, W. A., Budd, A. F., Cozzuol, M. A., Coppard, S. E., Duque-Caro, H., Finnegan, S., Gasparini, G. M., Grossman, E. L., Johnson, K. G., Keigwin, L. D., Knowlton, N., Leigh, E. G., Leonard-Pingel, J. S., Marko, P. B., Pyenson, N. D., Rachello-Dolmen, P. G., Soibelzon, E., Soibelzon, L., Todd, J. A., Vermeij, G. J., and Jackson, J. B. C.: Formation of the Isthmus of Panama, Sci. Adv., 2, 1–12, https://doi.org/10.1126/sciadv.1600883, 2016.
- Philander, S. G. and Fedorov, A. V.: Role of tropics in changing the response to Milankovich forcing some three million years ago, Paleoceanography, 18, 1045, https://doi.org/10.1029/2002PA000837, 2003.
- Pontes, G. M., Wainer, I., Taschetto, A. S., Sen Gupta, A., Abe-Ouchi, A., Brady, E. C., Chan, W. Le, Chandan, D., Contoux, C., Feng, R., Hunter, S. J., Kame, Y., Lohmann, G., Otto-Bliesner, B. L., Peltier, W. R., Stepanek, C., Tindall, J., Tan, N., Zhang, Q., and Zhang, Z.: Drier tropical and subtropical Southern Hemisphere in the mid-Pliocene Warm Period, Sci. Rep., 10, 13458, https://doi.org/10.1038/s41598-020-68884-5, 2020.
- Rebotim, A., Voelker, A. H. L., Jonkers, L., Waniek, J. J., Meggers, H., Schiebel, R., Fraile, I., Schulz, M., and Kucera, M.: Factors controlling the depth habitat of planktonic foraminifera in the

- subtropical eastern North Atlantic, Biogeosciences, 14, 827–859, https://doi.org/10.5194/bg-14-827-2017, 2017.
- Regenberg, M., Nürnberg, D., Steph, S., Groeneveld, J., Garbe-Schönberg, D., Tiedemann, R., and Dullo, W.-C.: Assessing the effect of dissolution on planktonic foraminiferal Mg/Ca ratios: Evidence from Caribbean core tops, Geochem. Geophy. Geosy., 7, Q07P15, https://doi.org/10.1029/2005GC001019, 2006.
- Ries, J. B.: Effect of ambient Mg/Ca ratio on Mg fractionation in calcareous marine invertebrates: A record of the oceanic Mg/Ca ratio over the Phanerozoic, Geology, 32, 981–984, https://doi.org/10.1130/G20851.1, 2004.
- Schlitzer, R.: Ocean Data View 5.2.0, https://odv.awi.de/, last access: 28 October 2019.
- Sepulchre, P., Arsouze, T., Donnadieu, Y., Dutay, J. C., Jaramillo, C., Le Bras, J., Martin, E., Montes, C., and Waite, A. J.: Consequences of shoaling of the Central American Seaway determined from modeling Nd isotopes, Paleoceanography, 29, 176–189, https://doi.org/10.1002/2013PA002501, 2014.
- Shackleton, N. J.: Attainment of isotopic equilibrium between ocean water and the benthonic foraminifera genus *Uvigerina*: isotopic changes in the ocean during the last glacial, Colloques Internationaux du C.N.R.S., 219, 203–209, 1974.
- Spero, H. J. and Michael, D.: The Influence of Symbiont Photosynthesis on the $\delta^{18}O$ and $\delta^{13}C$ Values of Planktonic Foraminiferal Shell Calcite, Symbiosis, 4, 213–228, 1987.
- Spero, H. J., Bijma, J., Lea, D. W., and Bemis, B. E.: Effect of seawater carbonate concentration on foraminiferal carbon and oxygen isotopes, Nature, 390, 497–500, https://doi.org/10.1038/37333, 1997.
- Stap, L. B., de Boer, B., Ziegler, M., Bintanja, R., Lourens, L. J., and van de Wal, R. S. W.: CO_2 over the past 5 million years: Continuous simulation and new δ^{11} B-based proxy data, Earth Planet. Sc. Lett., 439, 1–10, https://doi.org/10.1016/j.epsl.2016.01.022, 2016.
- Steinhardt, J., De Nooijer, L. L. J., Brummer, G. J. and Reichart, G. J.: Profiling planktonic foraminiferal crust formation, Geochem. Geophy. Geosy., 16, 2409–2430, https://doi.org/10.1002/2015GC005752, 2015.
- Steph, S.: Oxygen and carbon isotope ratios of foraminifers of ODP Site 165-1000, PANGAEA [data set], https://doi.org/10.1594/PANGAEA.272449, 2005.
- Steph, S., Tiedemann, R., Prange, M., Groeneveld, J., Nürnberg, D., Reuning, L., Schulz, M., and Haug, G. H.: Changes in Caribbean surface hydrography during the Pliocene shoaling of the Central American Seaway, Paleoceanography, 21, PA4221, https://doi.org/10.1029/2004PA001092, 2006a.
- Steph, S., Tiedemann, R., Groeneveld, J., Sturm, A., and Nürnberg, D.: Pliocene Changes in Tropical East Pacific Upper Ocean Stratification: Response to Tropical Gateways?, in: Proc. ODP, edited by: Tiedemann, R., Mix, A. C., Richter, C., and Ruddiman, W. F., College Station, TX (Ocean Drilling Program), Sci. Results, 202, 1–51, https://doi.org/10.2973/odp.proc.sr.202.211.2006, 2006b.
- Steph, S., Regenberg, M., Tiedemann, R., Mulitza, S., and Nürnberg, D.: Stable isotopes of planktonic foraminifera from tropical Atlantic/Caribbean core-tops: Implications for reconstructing upper ocean stratification, Mar. Micropaleontol., 71, 1–19, https://doi.org/10.1016/j.marmicro.2008.12.004, 2009.
- Steph, S., Tiedemann, R., Prange, M., Groeneveld, J., Schulz, M., Timmermann, A., Nürnberg, D., Rühlemann, C., Saukel,

- C., and Haug, G. H.: Early Pliocene increase in thermohaline overturning: A precondition for the development of the modern equatorial Pacific cold tongue, Paleoceanography, 25, PA2202, https://doi.org/10.1029/2008PA001645, 2010.
- Tierney J. E. and Malevich, S. B.: Bayesian Calibration of the Mg/Ca Paleothermometer in Planktic Foraminifera, Paleoceanography and Paleoclimatology, 34, 2005–2030, https://doi.org/10.1029/2019PA003744, 2019.
- Vallé, F., Westerhold, T., and Dupont, L.: Orbital-driven environmental changes recorded at ODP Site 959 (eastern equatorial Atlantic) from the Late Miocene to the Early Pleistocene, Int. J. Earth Sci., 106, 1161–1174, https://doi.org/10.1007/s00531-016-1350-z, 2016.
- van der Weijst, C. M. H., Winkelhorst, J., Lourens, L., Raymo, M. E., Sangiorgi, F. and Sluijs, A.: A Ternary Mixing Model Approach Using Benthic Foraminifer δ¹³C-δ¹⁸O Data to Reconstruct Late Pliocene Deep Atlantic Water Mass Mixing, Paleoceanography and Paleoclimatology, 35, e2019PA003804, https://doi.org/10.1029/2019PA003804, 2020.
- Venancio, I. M., Mulitza, S., Govin, A., Santos, T. P., Lessa, D. O., Albuquerque, A. L. S., Chiessi, C. M., Tiedemann, R., Vahlenkamp, M., Bickert, T., and Schulz, M.: Millennial- to Orbital-Scale Responses of Western Equatorial Atlantic Thermocline Depth to Changes in the Trade Wind System Since the Last Interglacial, Paleoceanogr. Paleoclimatology, 33, 1490–1507, https://doi.org/10.1029/2018PA003437, 2018.
- Verstraete, J. M.: The seasonal upwellings in the Gulf of Guinea, Prog. Oceanogr., 29, 1–60, https://doi.org/10.1016/0079-6611(92)90002-H, 1992.
- von der Heydt, A. S. and Dijkstra, H. A.: The impact of ocean gateways on ENSO variability in the Miocene, Geol. Soc. Spec. Publ., 355, 305–318, https://doi.org/10.1144/SP355.15, 2011.
- Wagner, T.: Pliocene-Pleistocene deposition of carbonate and organic carbon at Site 959: Paleoenvironmental implications for the eastern equatorial Atlantic off the Ivory Coast/Ghana, in: Proc. ODP, edited by: Mascle, J., Lohmann, G. P., and Moullade, M., College Station, TX (Ocean Drilling Program), Sci. Results, 159, 539–555, 1998.
- Wiafe, G. and Nyadjro, E. S.: Satellite observations of upwelling in the gulf of Guinea, IEEE Geosci. Remote S., 12, 1066–1070, https://doi.org/10.1109/LGRS.2014.2379474, 2015.
- Wilson, C. and Adamec, D.: A global view of biophysical coupling from SeaWiFS and TOPEX satellite data, 1997–2001, Geophys. Res. Lett., 29, 98-1–98-4, https://doi.org/10.1029/2001GL014063, 2002.
- Zhang, X., Prange, M., Steph, S., Butzin, M., Krebs, U., Lunt, D. J., Nisancioglu, K. H., Park, W., Schmittner, A., Schneider, B., and Schulz, M.: Changes in equatorial Pacific thermocline depth in response to Panamanian seaway closure: Insights from a multi-model study, Earth Planet. Sc. Lett., 317–318, 76–84, https://doi.org/10.1016/j.epsl.2011.11.028, 2012.
- Zweng, M. M., Reagan, J. R., Antonov, J. I., Locarnini, R. A., Mishonov, A. V., Boyer, T. P., Garcia, H. E., Baranova, O. K., Johnson, D. R., Seidov, D., and Biddle, M. M.: World Ocean Atlas 2013, Volume 2: Salinity, edited by: Levitus, S., NOAA Atlas NESDIS, 74, 39 pp., 2013.