



# Precise timing of MIS 7 substages from the Austrian Alps

Kathleen A. Wendt<sup>1,a</sup>, Xianglei Li<sup>2</sup>, R. Lawrence Edwards<sup>2</sup>, Hai Cheng<sup>3,2</sup>, and Christoph Spötl<sup>1</sup>

<sup>1</sup>Institute of Geology, University of Innsbruck, Innrain 52, 6020 Innsbruck, Austria

<sup>2</sup>Department of Earth Sciences, University of Minnesota, 116 Church Street SE, Minneapolis, MN 55455, USA

<sup>3</sup>Institute of Global Environmental Change, Xi'an Jiaotong University, Xi'an 710049, China

<sup>a</sup>current address: College of Earth, Ocean, and Atmospheric Sciences, Oregon State University, Corvallis, OR 97331, USA

**Correspondence:** Kathleen A. Wendt (kathleen.wendt@oregonstate.edu)

Received: 11 November 2020 – Discussion started: 20 November 2020

Revised: 27 May 2021 – Accepted: 2 June 2021 – Published: 9 July 2021

**Abstract.** Investigating the precise timing of regional-scale climate changes during glacial terminations and the interglacial periods that follow is key to unraveling the mechanisms behind these global climate shifts. Here, we present a high-precision time series of climate changes in the Austrian Alps that coincide with the later portion of Termination III (TIII), the entire penultimate interglacial (Marine Isotope Stage (MIS) 7), Termination IIIa (TIIIa), and the penultimate glacial inception (MIS 7–6 transition). Using state-of-the-art mass spectrometry techniques, we have constructed a uranium-series chronology with relative age uncertainties averaging 1.7‰ (2σ) for our study period (247 to 191 thousand years before present, ka). Results reveal the onset of warming in the Austrian Alps associated with TIII at 242.5 ± 0.2 ka and the duration of MIS 7e warming between 241.8 and 236.7 (± 0.6) ka. An abrupt shift towards higher δ<sup>18</sup>O values at 216.8 ka marks the onset of regional warming associated with TIIIa. Two periods of high δ<sup>18</sup>O values (greater than −10‰ Vienna Pee Dee Belemnite (VPDB)) between 215.9–213.3 and 204.3–197.5 (± 0.4) ka coincide with interglacial substages MIS 7c and 7a, respectively. Multiple fluorescent inclusions suggest a partial retreat of the local Alpine glacier during peak obliquity forcings at 214.3 ± 0.4 ka. Two newly collected stalagmites from Spannagel Cave (SPA146 and 183) provide high-resolution replications of the latter portion of the MIS 7a-to-6e transition. The resulting multi-stalagmite record reveals important chronological constraints on climate shifts in the Austrian Alps associated with MIS 7 while offering new insight into the timing of millennial-scale changes in the North Atlantic realm leading up to TIII and TIIIa.

## 1 Introduction

Marine Isotope Stage (MIS) 7 (ca. 246–186 thousand years before present (ka), where present is 1950 CE) stands distinctively apart from the last several interglacial cycles. Following the low-amplitude glacial Termination III (TIII), MIS 7e was a relatively weak interglacial that returned to glacial conditions (MIS 7d) within 20 thousand years (ky) (PAGES, 2016). Glacial conditions terminated with a second deglaciation (TIIIa), which gave way to a second interglacial with three distinct substages (MIS 7c, b, a). Although the inception of an interglacial is ultimately paced by astronomical forcing, the precise timing (millennial scale) of each glacial termination and the strength of the successive interglacial depends on various global climate parameters and feedbacks. Investigating these internal forcings requires the intercomparison of precisely dated climate records in order to identify leads, lags, and synchronicities across different climate zones. The role of forcings that led to the last two glacial terminations and the variability within the last two interglacial periods (MIS 5e and Holocene) have been well studied. Obtaining records from MIS 7 and the penultimate glaciation that contain sufficient resolution and chronological precision to make meaningful regional comparisons, however, has proved challenging. In the North Atlantic realm, marine records show that major meltwater pulse events punctuated a period of rapid sea surface warming associated with TIII and TIIIa (e.g., Channell et al., 2012; Hodell et al., 2008; Martrat et al., 2004, 2007). The chronologies of these marine records, however, are frequently dependent on orbital tuning or alignment to global benthic δ<sup>18</sup>O stacks, which feature large uncertainties of ± 10 ka during MIS 7 (e.g., LR04

stack; Lisiecki and Raymo, 2005). In continental Europe, cave and lacustrine records indicate abrupt environmental shifts associated with the MIS 7 substages (e.g., Tzedakis et al., 2003; Roucoux et al., 2008; Despart et al., 2006) and TIII (Pérez-Mejías et al., 2017) accompanied by regional temperature and atmospheric circulation changes (e.g., Spötl et al., 2008; Badertscher et al., 2011; Columbu et al., 2019) often in step with North Atlantic climate change (Denniston et al., 2018). However very few terrestrial records span the entirety of MIS 7 and its glacial transitions. A lack of absolute-dated, continuous records hinders the ability to capture the timing and full duration of regional climate changes, resulting in critical gaps in knowledge.

This study aims to determine the onset of warming in continental Europe associated with TIII and TIIIa, as well as the regional climate variations during the five substages of MIS 7. To do so, we turn to the Austrian Alps (Fig. 1). Over the last century, the Alps experienced twice the amplitude of temperature change relative to the mean Northern Hemisphere (Auer et al., 2007), contributing to a 45 % reduction of glacier surface and roughly 50 % of ice volume between 1900 and 2011 (Huss, 2012). This high degree of sensitivity renders the Austrian Alps an ideal location to pinpoint the timing of continental temperature variations. Here, we focus on Spannagel Cave – a high-altitude marble cave located in the central Austrian Alps. Drip waters in this cave are fed by glacial and snowpack melt (Mangini et al., 2005). Past studies demonstrate that Spannagel speleothem  $\delta^{18}\text{O}$  represents a robust proxy of local winter temperatures and moisture sources, the latter being dominated by the North Atlantic Ocean (Mangini et al., 2005; see Sect. 2.1). Pioneering work by Holzkämper et al. (2005) and Spötl et al. (2007, 2008) presented multiple MIS 7 stalagmites and flowstones deposited in Spannagel Cave. Since these studies, new developments in the measurement precision of U and Th isotopes by Cheng et al. (2013) and Craig et al. (2016, 2017) have allowed for ultra-high age precision, with  $2\sigma$  absolute age uncertainties averaging  $\pm 300$  years for MIS 7. In addition, two newly discovered stalagmites from Spannagel Cave provide further insight into the penultimate glacial inception (MIS 7–6 transition). The resulting Spannagel  $\delta^{18}\text{O}$  record provides a high-precision chronology of abrupt climate change in Europe during MIS 7 while addressing the need for absolute-dated paleorecords from regions that are sensitive to the North Atlantic realm.

## 2 Study site

Spannagel Cave (Fig. 1;  $47^{\circ}04'54''\text{N}$ ,  $11^{\circ}40'2''\text{E}$ ; 2300 to 2530 m a.s.l.) is located above the timberline in the vicinity of a retreating glacier (Hintertux Glacier) close to the main Alpine crest. Previous publications provide details on the setting of this cave (Spötl et al., 2004; Spötl and Mangini 2007, 2010). A few salient features relevant for this study are sum-

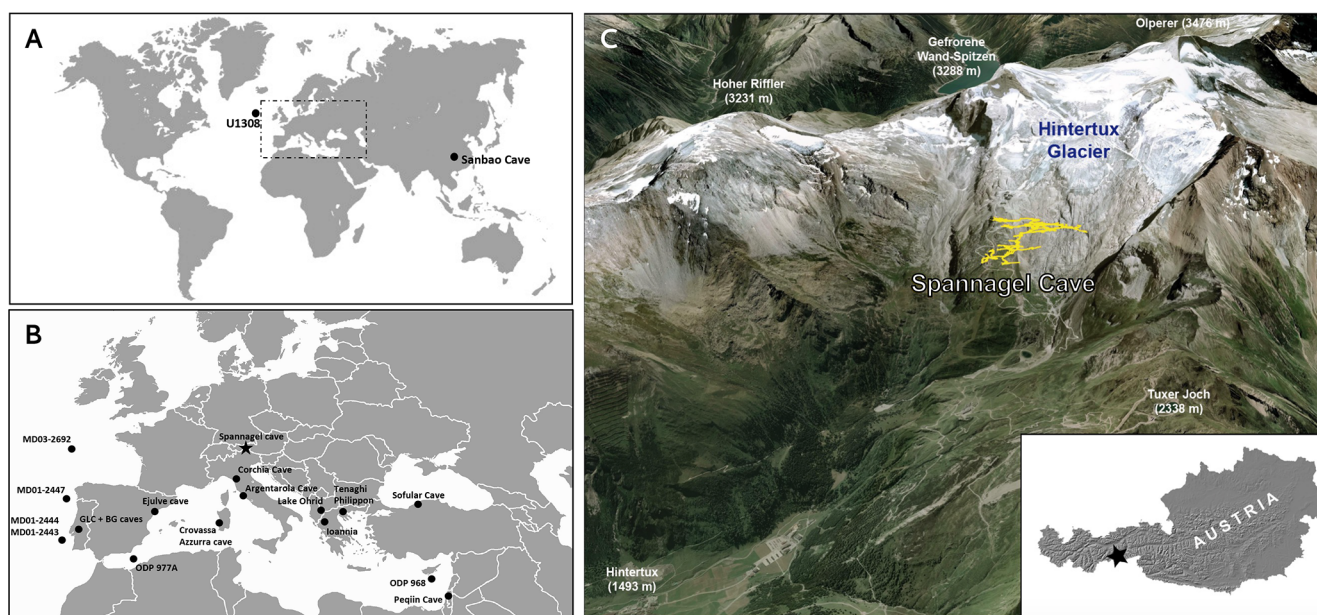
marized here. Spannagel Cave developed in a ca. 20 m thick Upper Jurassic marble (Hochstegen Formation) sandwiched between gneiss bedrock. An interesting feature of Spannagel Cave drip waters is that they are rich in U. Cave water U concentrations range from 5 ppb (small cave stream) to 33 ppb (stalactite drip water). As a result, calcitic speleothems from this cave are exceptionally high in U concentrations (3 to 399 ppm). The U is most likely sourced from the overlying gneiss which yields significantly higher U concentrations (3.4–12.0 ppm) than the marble (0.3–2.2 ppm).

Spannagel is a well-ventilated cave system with stable air temperatures in the interior of the cave that stay within a narrow range of  $+1.8$  to  $+2.2^{\circ}\text{C}$  (measured at several sites using data loggers over a period of about 20 years). These values are about  $2^{\circ}\text{C}$  higher than the mean annual air temperature at the elevation of the cave, which is a reflection of the small positive thermal anomaly due to the ascending geometry of the cave (chimney effect; Spötl and Pavuza, 2016). Relative humidity in the cave interior is invariably higher than 96 %. Today, the actively retreating Hintertux Glacier terminates ca. 500 m south of Spannagel Cave. During the last glacial maximum, the cave was completely covered by as much as 150–250 m of glacial ice (van Husen, 1987). The deposition of speleothems during several cold climate periods suggests that the Hintertux Glacier has remained largely temperate, or warm-based (Spötl and Mangini, 2007). Under glacial conditions, it is thought that the oxidation of pyrite in the host rock allowed karst dissolution beneath the glacier without the input of soil-derived carbon dioxide (Spötl and Mangini, 2007).

Stalagmite SPA121 (Fig. S1 in the Supplement) was found in the northern segment of the cave embedded in unconsolidated silty sand which was most likely transported into the cave by high-discharge streams during the last deglaciation. The stalagmite is 19.3 cm tall and was found attached to a platy and angular piece of calcite-cemented gravel. The surface of the sample is covered by a thin layer of medium gray, clay-rich calcite, but the interior preserves mostly transparent, inclusion-poor calcite, showing a striking pattern of cracks. The origin of these cracks is enigmatic but may be related to freezing of the cave or the sediments in which the sample was embedded during peak glacial periods. SPA183 is a 39 cm tall stalagmite collected from the central part of the cave and a slightly higher altitude than SPA 121. SPA183 revealed three distinct growth axes that are marked by variations in color (Fig. S1). SPA146 is a 24 cm tall stalagmite which grew in the same small chamber as SPA183. Both stalagmites were detached from their growth substrate and embedded in sand but likely transported less than a few meters. SPA146 shows two distinct growth axes (Fig. S1).

### 2.1 Climate setting

The Austrian Alps are intermediately situated between the westerlies and northerly flowing Mediterranean air masses.



**Figure 1.** (a, b) Location of paleorecords described in this paper. (c) Google Earth image of the Tux Valley showing the location of Spannagel Cave (yellow) adjacent to the glaciated main ridge of the Alps (oblique view towards SSE) © Google Earth.

Back-trajectory studies show that regional precipitation is predominantly sourced from North Atlantic and Arctic oceans ( $\sim 60\%$ ) and the Mediterranean Sea ( $\sim 20\%$ ) (Kaiser et al., 2002; Sodemann and Zubler, 2010). Seasonally, strong westerly flow during winter months transports moisture from the North Atlantic Ocean, whereas infrequent northerly flow from the Mediterranean Sea is more common during summer months (Kaiser et al., 2002; Sodemann and Zubler, 2010). Winter precipitation is stored in Alpine glaciers and snow cover. Glacial and snowpack melt is the dominant source of groundwater recharge in the Alps and the largest supplier to Spannagel drip waters (Mangini et al., 2005; Spötl and Mangini, 2007). Variations in the  $\delta^{18}\text{O}$  of calcite ( $\delta^{18}\text{O}_\text{c}$ ) that precipitates from drip waters have been shown to reflect variations in winter precipitation  $\delta^{18}\text{O}$  (Mangini et al., 2005; Spötl et al., 2006; Spötl and Mangini, 2002, 2007).

The Austrian Network for Isotopes in Precipitation (ANIP) reveals a tight coupling between the mean annual  $\delta^{18}\text{O}$  of regional precipitation and air temperatures (Kaiser et al., 2002) in concordance with other locations across the European Alps (e.g., Schürch et al., 2003; Field, 2010). On subannual scales, the mean monthly  $\delta^{18}\text{O}$  of ANIP stations show an almost parallel evolution with average air temperatures (Hager and Foelsche, 2015). Additional influences on  $\delta^{18}\text{O}$  may include changes in the proportion of seasonal precipitation, which is linked to moisture source. Stable isotope analysis of rainfall collected from the Patscherkofel mountain station (20 km northwest of Hintertux; 2200 m a.s.l.) suggests that  $\delta^{18}\text{O}$  precipitation sourced from the North Atlantic Ocean is depleted relative to Mediterranean sources, due to (i) the lower isotopic value of Atlantic Ocean wa-

ter and (ii) a longer transport pathway (Kaiser et al., 2002). However, due to the high elevation of our study site, orographic effects are likely to smooth any large source-based differences in precipitation  $\delta^{18}\text{O}$ .

Spannagel  $\delta^{18}\text{O}_\text{c}$  is a robust proxy for (predominantly winter) surface air temperatures on annual to orbital timescales (Mangini et al., 2005; Spötl et al., 2006; Spötl and Mangini, 2002, 2007), as similarly documented in speleothem records across the European Alps (e.g., Boch et al., 2011; Moseley et al., 2014; Johnston et al., 2018; Wilcox et al., 2020). Major shifts in Spannagel  $\delta^{18}\text{O}_\text{c}$  may be further amplified by (i) changes to the  $\delta^{18}\text{O}$  of moisture sources, such as meltwater pulses in the North Atlantic (e.g., Mangini et al., 2007), (ii) changes in the degree of moisture recycling along flow paths, and (iii) changes in the seasonal proportions of annual totals. For example, a northerly displaced polar front and warmer sea surface temperatures (SSTs) likely contributed to increased advection across the Mediterranean during interglacial periods (Drysdale et al., 2009), resulting in a greater input of heavier  $\delta^{18}\text{O}$  Mediterranean moisture to the Austrian Alps during the summer (Moseley et al., 2015). Such a change in atmospheric circulation would act as a positive, yet relatively minor, feedback to the temperature-dominated Spannagel  $\delta^{18}\text{O}_\text{c}$  signal.

### 3 Methods

Stalagmites SPA121, 146, and 183 were halved and polished. Subsamples for U–Th dating ( $n = 40$ ) were hand drilled along the growth axis of halved stalagmites. Subsample trenches were drilled no larger than 1 mm in width, such that



the sampling error ( $\sim 175$  years) remained within the analytical uncertainties (see Results). Target sample weights ranged from 200 to 20 mg in concordance with changes in U concentration. Subsamples were spiked with a mixed  $^{233}\text{U}$ – $^{236}\text{U}$ – $^{229}\text{Th}$  spike similar to that described in Edwards et al. (1987). Procedures for U and Th chemical separation and preparation of reagent solutions follow the methods described in Edwards et al. (1987) and Shen et al. (2002).

U and Th isotopic measurements were made on a Thermo Scientific Neptune Plus MC-ICP-MS following the instrument calibration and the Faraday cup measurement method described in Cheng et al. (2013). In addition, a  $10^{13} \Omega$  amplifier was installed within the detection system in order to collect low ion beam intensities (e.g.,  $^{234}\text{U}$  and  $^{230}\text{Th}$ ) (Craig et al., 2016, 2017, and references therein). The methods of gain calibration and dynamic time correction of the high resistor are largely based on Craig et al. (2016, 2017). Each sample was measured for 300 s or longer. Intensities of  $^{234}\text{U}$  and  $^{230}\text{Th}$  beams were on average 15 and 5 mV, respectively.

Stable isotope samples were micromilled continuously along the growth axis of each stalagmite at 0.15–0.20 mm increments. A total of 946 stable isotope measurements on stalagmite SPA121 were previously published in Spötl et al. (2008), 890 and 583 new stable isotope measurements from stalagmites SPA183 and SPA146, respectively, are reported here. A total of 13 Hendy tests were drilled along individual growth layers from stalagmites SPA146 and SPA183 (Figs. S4 and S5 in the Supplement). All calcite powders were analyzed using a GasBench II coupled with a Delta V Plus isotope ratio mass spectrometer. The  $1\sigma$  precision is 0.06 and 0.08 ‰ for  $\delta^{13}\text{C}$  and  $\delta^{18}\text{O}$ , respectively. Results are reported relative to Vienna Pee Dee Belemnite (VPDB).

## 4 Results

Resulting U–Th ages and their respective replicates are in stratigraphic order within uncertainties (Table S1). This study focuses on the MIS 7 portion of stalagmite SPA121, which was deposited without interruption between 248.5 and 191.5 ( $\pm 1$ ) ka (see Spötl et al., 2008, for details on all SPA121 growth phases). New U–Th ages for this stalagmite fall within age uncertainties of the previously published ages (Spötl et al. 2008; Fig. 2). Similar  $\delta^{234}\text{U}_i$  values and  $^{232}\text{Th}$  and  $^{238}\text{U}$  concentrations further underscore a high degree of reproducibility between the two SPA121 data sets, which were measured in different laboratories using different instruments (MC-ICP-MS vs. TIMS). New SPA121 ages improve the precision of previously published age uncertainties by an order of magnitude (Fig. 2), from an average of 1.7 % to 0.17 %.

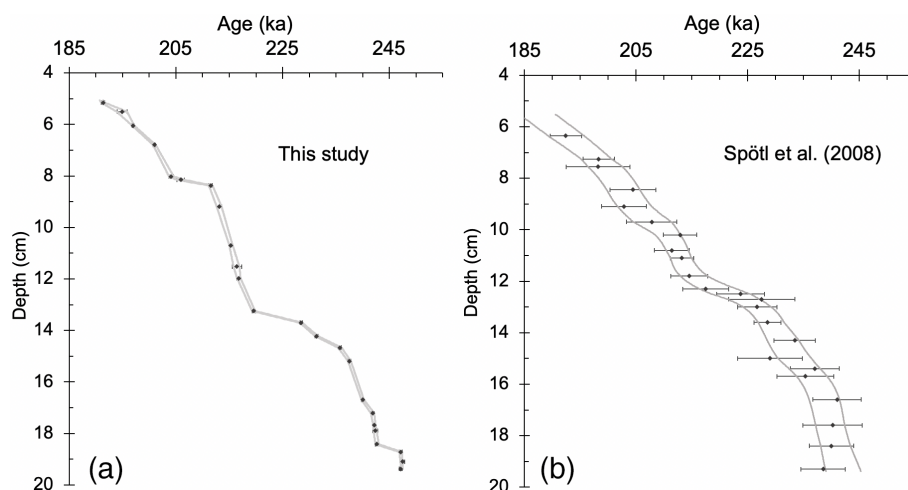
The late MIS 7 growth phase of stalagmites SPA183 and SPA146 occurred between 191.9–190.6 ( $\pm 0.6$ ) ka and 191.6–182.3 ( $\pm 0.3$ ) ka, respectively. The exact onset of growth is unknown, as both stalagmites show evidence of

diagenesis spanning first 2–3 cm of the late MIS 7 growth phase (Fig. S2 in the Supplement; Table S1 in the Supplement). Evidence of diagenetic alteration includes a conspicuously white, milky calcite fabric and U–Th ages that are out of stratigraphic order and unable to be replicated. As a result, this study focuses only on the unaltered portion of the late MIS 7 growth phases of stalagmites SPA183 and SPA146 (Fig. S1). Relative age uncertainties of SPA146 and 183 average 0.09 % and 0.16 %, respectively. Significantly higher  $\delta^{234}\text{U}_i$  values from SPA146 and 183 relative to SPA121 suggest differing drip sources between the first two neighboring stalagmites and SPA121. Growth rates calculated from new SPA121 ages closely agree with previously published data in Spötl et al. (2008) (Fig. 2). The average growth rate is  $5.6 \mu\text{m yr}^{-1}$ , excluding one period of exceptionally low growth rate ( $0.8 \mu\text{m yr}^{-1}$ ) between 231.1 and 219.6 ( $\pm 0.6$ ) ka. In contrast, average growth rates of SPA183 and SPA146 are higher (63 and  $140 \mu\text{m yr}^{-1}$ , respectively). Differences in growth rates are likely due to differing drip sources.

SPA121 stable isotope values used in this study are from Spötl et al. (2008). New stable isotope data from SPA146 and 183 are reported in Table S2 in the Supplement. The range of SPA121  $\delta^{18}\text{O}_c$  values ( $-8.1\text{‰}$  to  $-14.7\text{‰}$ ) and  $\delta^{13}\text{C}$  values ( $9.7\text{‰}$  to  $0.8\text{‰}$ ) is in agreement with newly measured  $\delta^{18}\text{O}_c$  values from SPA146 and SPA183 (Fig. S3 in the Supplement). Slight ( $< 1\text{‰}$ ) offsets in absolute values between stalagmites are observed, but do not influence the relative variations in stable isotopes which are the focus of this study. Hendy test results (Figs. S4 and S5; Spötl et al., 2008) show no evidence for significant kinetic fractionation during the deposition of all three stalagmites.

The  $\delta^{18}\text{O}_c$  signature of SPA stalagmites is depleted during the MIS 7 warm intervals (average  $-9.2\text{‰}$ ) relative to the Holocene (average  $-7.8\text{‰}$ ; Spötl et al., 2004), which suggests cooler winter temperatures during MIS 7. This is consistent with globally distributed evidence suggesting cooler Northern Hemisphere temperatures throughout MIS 7 (PAGES, 2016) in conjunction with lower sea levels (Robinson et al., 2002; Thompson and Goldstein, 2005; Dutton et al., 2009; Andersen et al., 2010; Murray-Wallace, 2002) and atmospheric  $p\text{CO}_2$  (Bazin et al., 2013) relative to the Holocene.

The  $\delta^{13}\text{C}$  signature of all three stalagmites is higher relative to modern and Holocene speleothems ( $-10\text{‰}$  to  $-7\text{‰}$ ), reflecting a signal that is buffered by the isotopic composition of the host rock (Spötl et al., 2004). High and commonly positive  $\delta^{13}\text{C}$  values indicate no significant input of organic C into the system, thereby indicating an absence of soil and vegetation above the cave throughout the duration of speleothem deposition (Spötl et al., 2008). Cooler surface temperatures and the absence of soil argue for a significantly larger Hintertux Glacier during MIS 7 relative to today, likely covering a large portion of the cave. The growth of speleothems during cold climate periods of MIS 7 is likely



**Figure 2.** Depth vs. age along the growth axis of stalagmite SPA121 with associated  $2\sigma$  age uncertainties from this study (a) and Spötl et al. (2008) (b). Gray lines show upper and lower  $2\sigma$  uncertainties of each age model.

due to the warm-based nature of the glacier, which provides a supply of meltwater while preventing the cave from freezing.

## 5 Discussion

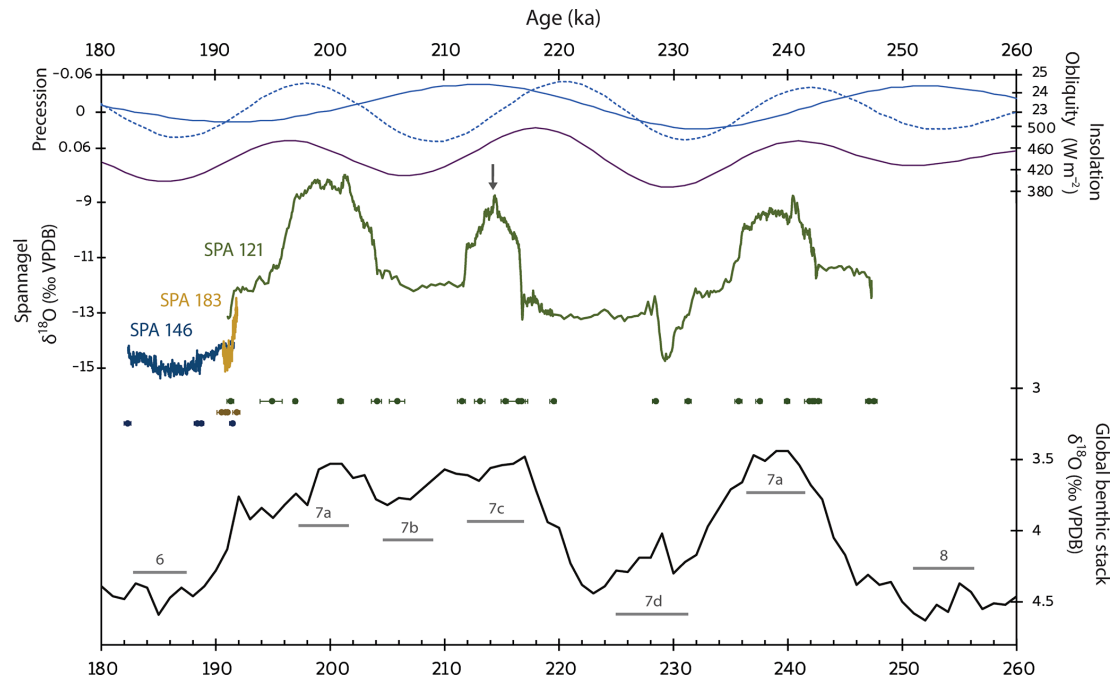
The new Spannagel  $\delta^{18}\text{O}$  record spans the period of Northern Hemisphere warming associated with the later portion of TIII, the five substages of MIS 7, TIIIa, and the MIS 7–6 glacial inception (Fig. 3). Due to our unprecedented age control, we can determine the precise timing of regional changes associated with each MIS 7 substage, as well as the onset of warming in the Austrian Alps associated with TIII and TIIIa (Fig. 4). While terrestrial records cannot directly date changes to the ocean–cryosphere system during a glacial termination, the climatic excursions in high-sensitivity regions, such as the Austrian Alps, provide key temporal constraints on the climate events leading up to and during these transitions.

Following the start of speleothem growth at  $247.3 \pm 0.2$  ka, an abrupt shift towards higher  $\delta^{18}\text{O}$  values at  $242.5 \pm 0.3$  ka marks the onset of regional warming associated with the TIII deglaciation. The ensuing interglacial period (MIS 7e) is characterized by high  $\delta^{18}\text{O}$  values (greater than  $-10\text{‰}$ ) and spanned 5 ky from 241.8 to 236.0 ( $\pm 0.3$ ) ka. Depleted  $\delta^{18}\text{O}$  values (less than  $-12\text{‰}$ ) between 234.3 and 216.9 ( $\pm 0.3$ ) ka coincide with MIS 7d. Maximum regional cooling occurred between 231.3–228.6 ( $\pm 0.2$ ) ka. An abrupt shift towards higher  $\delta^{18}\text{O}$  values at  $216.8 \pm 0.3$  ka marks the onset of regional warming associated with TIIIa. Two periods of high  $\delta^{18}\text{O}$  values between 215.7–212.9 ( $\pm 0.4$ ) ka ( $> -10\text{‰}$ ) and 201.8–197.1 ( $\pm 0.5$ ) ka ( $-8.7\text{‰}$ ) coincide with interglacial periods MIS 7c and 7a, respectively. A final shift towards lower  $\delta^{18}\text{O}$  values from 197.1 to 191.4 ( $\pm 0.3$ ) ka coincides with the MIS 7–6 transition, the

latter portion of which is replicated by stalagmites SPA 146 and 183.

On millennial timescales, remarkable similarities are observed between Spannagel  $\delta^{18}\text{O}$  and paleorecords that are sensitive to the North Atlantic climate (Fig. 4). These similarities highlight the rapid climatic link between the European Alps and North Atlantic realm, as observed in later interglacial periods (e.g., Holzkämper et al., 2004; Mangini et al., 2007; Wilcox et al., 2020) and glacial periods (e.g., Moseley et al., 2014; Mayr et al., 2019). Most striking is the millennial-scale covariance of Spannagel  $\delta^{18}\text{O}$  and Chinese monsoon  $\delta^{18}\text{O}$ , which is explained through the following teleconnections: temperature anomalies in the North Atlantic region influence the intensity of heat transport by northern Hadley cell circulation, which triggers a latitudinal shift in its ascending branch, known as the Intertropical Convergence Zone (ITCZ). Latitudinal shifts in the ITCZ, in turn, influence the Chinese monsoon strength (see Cheng et al., 2016, for details). Thus, both Chinese and Spannagel speleothems respond to common climate forcings on millennial timescales. Identifying the mechanisms behind North Atlantic-forced excursions in Spannagel  $\delta^{18}\text{O}_\text{c}$  is challenging due to the complex array of processes that influence Spannagel  $\delta^{18}\text{O}$  but is likely linked to synchronous temperature changes and/or latitudinal shifts in the westerlies. In alignment with previous work, we interpret Spannagel  $\delta^{18}\text{O}_\text{c}$  as a faithful recorder of millennial-scale changes in the North Atlantic realm during MIS 7.

For the remainder of this discussion, we will examine the variations in Spannagel  $\delta^{18}\text{O}$  associated with MIS 7 in order to provide new temporal constraints on climate changes in the Austrian Alps, as well as new insights into millennial-scale changes in the North Atlantic leading up to TIII and TIIIa.



**Figure 3.** Obliquity (blue), precession (dashed blue), and  $65^{\circ}$  N July insolation (dark purple) from Berger (1978). Spannagel  $\delta^{18}\text{O}$  from stalagmites SPA121 (green), SPA183 (yellow), and SPA146 (dark blue) (this study). Global stacked benthic  $\delta^{18}\text{O}$  (black; Lisiecki and Raymo, 2005) plotted with MIS substage labels (gray) for reference. Arrow represents the age of fluorescent inclusions, which suggest a partial retreat of the Hintertux Glacier ( $214.3 \pm 0.4$  ka).

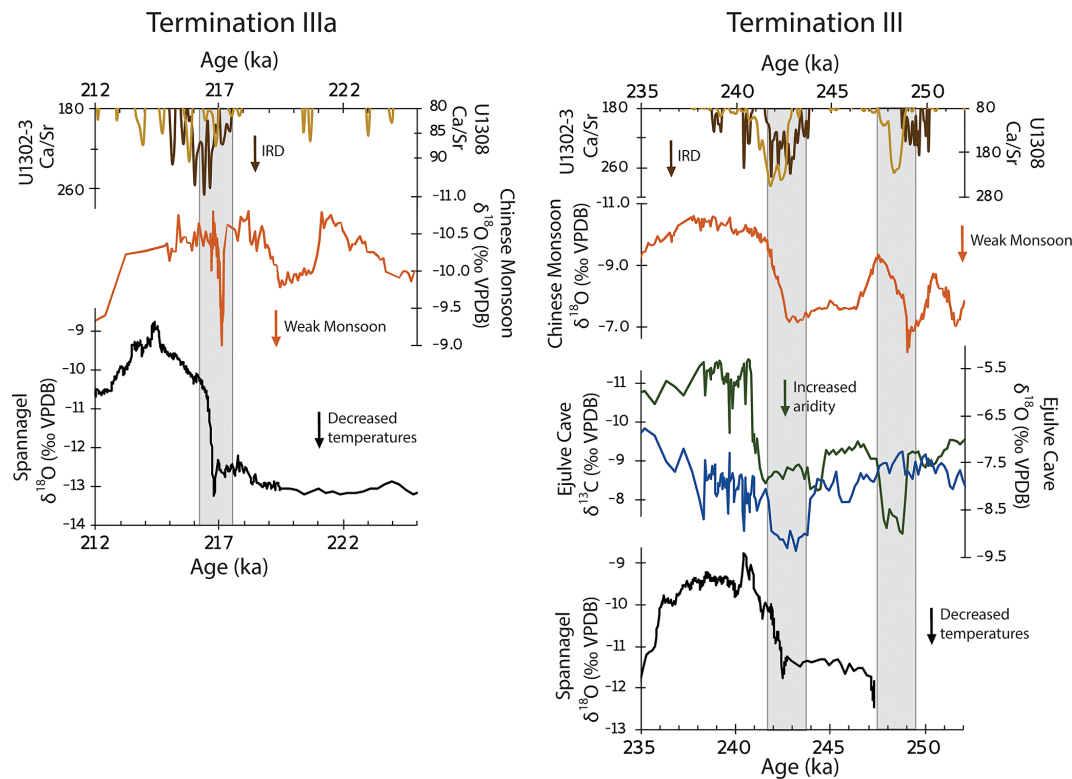
### 5.1 Termination III

The last four main glacial terminations can be separated into two categories: those that were interrupted by Northern Hemisphere stadial events (TI and TIII) and those that were uninterrupted or minimally interrupted (TII and TIV) (Cheng et al., 2009). During TI, multiple meltwater pulses sourced from the decaying Northern Hemisphere ice sheets resulted in a stratification of surface waters and expansion of winter sea ice in the North Atlantic realm (Denton et al., 2010). The expansion of sea ice amplified seasonality, such that Europe experienced cold and arid winter conditions (e.g., Renssen and Isarin, 2001).

Peak concentrations of ice-rafted detritus (IRD) in North Atlantic sediments indicate that TIII, similar to TI, was punctuated by two discharge events, S8.2 and S8.1 (Fig. 4; Channell et al., 2012). Well-dated Spanish speleothems constrain the timeline of these events, starting with S8.2, at 249–247.4 ka (Pérez-Mejías et al., 2017). The onset of speleothem deposition in Spannagel Cave coincides with the end of the S8.2 event (Fig. 4). We interpret the lack of deposition during and prior to the S8.2 event as possible evidence for freezing conditions in Spannagel Cave during stadial conditions. Following the S8.2 event, a resumption of warmer North Atlantic conditions contributed to increased humidity in Spain ( $248 \pm 2$  ka; Pérez-Mejías et al., 2017), an abrupt strengthening of the Chinese monsoon ( $247.6 \pm 0.9$  ka; Cheng et al.,

2009), and above-freezing temperatures in the central Alps prompting speleothem growth ( $247.3 \pm 0.2$  ka).

A second discharge event (S8.1) occurred at 244.7–241 ka and coincided with a depletion in Spanish speleothem  $\delta^{18}\text{O}_c$  (Pérez-Mejías et al., 2017), which is interpreted as the sudden arrival of meltwater (depleted  $\delta^{18}\text{O}$ ) into North Atlantic intermedial latitudes similar to processes observed during TI. The depleted  $\delta^{18}\text{O}$  signal was likely transported downstream to the Austrian Alps. The short negative excursion in Spannagel  $\delta^{18}\text{O}_c$  starting at  $242.6 \pm 0.3$  ka may represent the muted signature of this event. Following the event, Spannagel  $\delta^{18}\text{O}$  exhibits an abrupt increase between 242.5 and 241.9 ( $\pm 0.3$ ) ka. This major shift in Spannagel  $\delta^{18}\text{O}$  coincides with remarkable precision with well-dated records that are sensitive to North Atlantic climate changes, including vegetation productivity in the Iberian Peninsula ( $241.6$ – $240.7 \pm 1.6$  ka; Pérez-Mejías et al., 2017) and Chinese monsoon intensity ( $242.8$ – $241.01 \pm 0.9$  ka; Cheng et al., 2009, 2016). The Spannagel timing of TIII additionally coincides (within uncertainties) with an abrupt warming of SSTs in the North Atlantic (Martrat et al., 2007) and Mediterranean (Fig. 5; Martrat et al., 2004). Combined, these globally distributed records point to a rapid warming in the North Atlantic realm at this time. We interpret the  $\sim 3\text{‰}$  increase in Spannagel  $\delta^{18}\text{O}_c$  as an abrupt rise in local winter temperatures. A possible increase in the advection of isotopically enriched Mediterranean moisture to the Austrian Alps



**Figure 4.** Millennial-scale events leading up to glacial terminations III and IIIa. Ca/Sr ratios (a proxy for IRD) from North Atlantic sediment cores U1308 (brown; Channell et al., 2012) and U1302 and U1303 (yellow; Hodell et al. 2008), Chinese stalagmite  $\delta^{18}\text{O}$  (orange; Cheng et al., 2016), Ejulve cave  $\delta^{18}\text{O}$  (blue) and  $\delta^{13}\text{C}$  (green) from southeastern Spain (Pérez-Mejías et al., 2017), and Spannagel Cave  $\delta^{18}\text{O}$  from the Austrian Alps (black; this study). Major IRD events highlighted in gray.

may have amplified this warming signal, although the extent to which Mediterranean-sourced precipitation influences the  $\delta^{18}\text{O}$  signature at our study site is still unclear. Using our high-precision chronology, we assign the onset of warming to  $242.5 \pm 0.3$  ka.

The Spannagel  $\delta^{18}\text{O}$  record indicates a  $7.6 \pm 0.3$  ky lag in the onset of regional warming relative to the rise in  $65^\circ\text{N}$  summer insolation associated with TIII (Berger, 1978). The observed lag is similar but greater than the  $5.1 \pm 0.9$  ky lag in regional warming relative to TII, as recorded in a speleothem from Hölloch on the northern rim of the Alps (Moseley et al., 2015). A likely explanation for a longer lag time may be the low obliquity forcings during TIII, resulting in lower-than-average insolation during boreal summers, which may have delayed warming in the Alps until near-peak insolation.

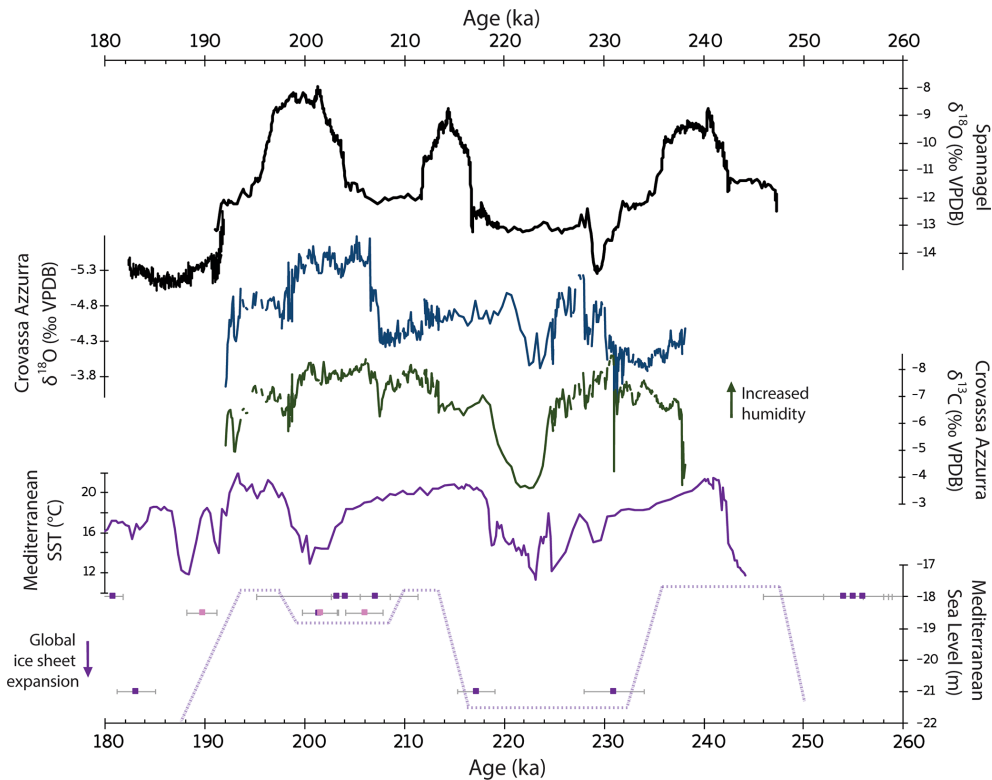
## 5.2 MIS 7e and 7d

Following TIII, a period of high Spannagel  $\delta^{18}\text{O}$  values ( $-10\text{‰}$ ) between  $241.8$  and  $236.0 (\pm 0.3)$  ka marks warmer temperatures in the Austrian Alps associated with MIS 7e (Fig. 3). This interval coincides with increased humidity in the Iberian Peninsula (Pérez-Mejías et al., 2017) and Italy (Columbu et al., 2019) and an expansion of forests in Greece

(Tzedakis et al., 2003; Roucoux et al., 2008). Spannagel  $\delta^{18}\text{O}$  values reach a maximum at  $240.5 \pm 0.3$  ka, coinciding with peak  $65^\circ\text{N}$  summer insolation at  $241.0$  ka (Berger et al., 1978). The end of MIS 7e is characterized by a slow decline starting at  $236.0 \pm 0.3$  ka, followed by an abrupt drop ( $-9.9\text{‰}$  to  $-12\text{‰}$ ) between  $236.0$  and  $234.3 (\pm 0.3)$  ka. This period coincides with a steady decline of vegetation productivity in the Iberian Peninsula starting at  $238.4 \pm 2$  ka (Pérez-Mejías et al., 2017) and a shift towards cooler conditions between  $\sim 237$  and  $239$  ka in southeastern Europe (Tzedakis et al., 2003; Roucoux et al., 2008). Sardinian stalagmites, however, indicate persistent Mediterranean advection (as suggested by humid conditions) up to  $230.1 \pm 1.6$  ka (Fig. 5; Columbu et al., 2019). A decoupling of Spannagel and Sardinian  $\delta^{18}\text{O}$  values at this time further underscores that temperature, not moisture source, was the primary driver of Spannagel  $\delta^{18}\text{O}$  depletion at this time.

Depleted Spannagel  $\delta^{18}\text{O}$  values ( $< -12\text{‰}$ ) from  $234.3$  to  $216.9 (\pm 0.3)$  ka coincide with MIS 7d (Fig. 3). Depleted Spannagel  $\delta^{18}\text{O}$  values during this time can be attributed to cooler local temperatures, although uninterrupted stalagmite deposition indicates that temperatures remained above freezing in this cave (Spötl and Mangini, 2007). Maximum cooling ( $< -13\text{‰}$ ) occurred between  $231.3$  and  $228.6 (\pm 0.3)$  ka.





**Figure 5.** MIS 7 records from the circum-Mediterranean region. Spannagel Cave  $\delta^{18}\text{O}$  (black; this study), Crovassa Azzurra (Sardinia, Italy)  $\delta^{18}\text{O}$  (blue) and  $\delta^{13}\text{C}$  (green) (Columbu et al., 2019), western Mediterranean SST (Martrat et al., 2004), and Mediterranean sea-level reconstructions (purple; Dutton et al., 2009) (pink; Bard et al., 2002). Purple dashed lines are for visual aid only; absolute sea levels are unknown. Spannagel  $\delta^{18}\text{O}$  events that are decoupled from Mediterranean temperatures and humidity records represent evidence for temperature-driven  $\delta^{18}\text{O}$  excursions in the Austrian Alps, as opposed to changes in the proportion of Mediterranean-sourced moisture arriving at our study site.

Maximum cooling coincides with the lowest  $65^\circ\text{N}$  summer insolation value ( $387\text{ W m}^{-2}$ ) over the last 800 ka, centered at 230.0 ka (Berger, 1978). Maximum cooling in the Alps also coincides with an abrupt weakening of the Chinese monsoon within  $\sim 1$  ka uncertainties (Cheng et al., 2009), suggesting Northern Hemisphere-wide cooling. During this time, sea level fell between  $-18.5\text{ m}$  and  $-21\text{ m}$  relative to modern levels throughout (Dutton et al., 2009), atmospheric  $p\text{CO}_2$  dipped below 203 ppmv between 229.6 and 220.9 ( $\pm 4$ ) ka (Bazin et al., 2013), and North Atlantic SSTs fell to near glacial levels (Martrat et al., 2007). In Europe,  $\delta^{13}\text{C}$  records from the Iberian Peninsula (Pérez-Mejías et al., 2017) and pollen records from Albania (Francke et al., 2016) and Greece (Tzedakis et al., 2003; Roucoux et al., 2008) indicate glacial-like conditions during MIS 7d. In the Mediterranean realm, increased aridity recorded by Sardinian speleothems between 225–221 ( $\pm 5$ ) ka (Fig. 5; Columbu et al., 2019) and Peqiin Cave in northern Israel at  $223 \pm 4$  ka (Bar-Matthews et al., 2003) overlap within age uncertainties of Spannagel-determined MIS 7d. Overall, the Spannagel record provides new age constraints for the timing and duration of maximum stadial conditions in Europe associated with MIS 7d.

Following the 2.7 ky time period of maximum cooling, Spannagel  $\delta^{18}\text{O}$  values plateau at low ( $< -12\text{‰}$ ) values until  $216.8 \pm 0.3$  ka. Low Mediterranean Sea levels (Dutton et al., 2009) and meltwater pulses in the Black Sea (Badertscher et al., 2011) between  $\sim 230$  and 217 ka support the presence of Eurasian ice sheets, which likely contributed to cooler temperatures and/or southerly shifted westerlies over Europe.

### 5.3 Termination IIIa

THIIa is often referred to an “extra” termination that resulted from the collapse of MIS 7d ice sheets in response to anomalously high insolation. Similar to main glacial terminations, THIIa is characterized by a rapid rise in North Atlantic SSTs (e.g., Martrat et al., 2007), atmospheric  $p\text{CO}_2$  (Bazin et al., 2013), global benthic marine  $\delta^{18}\text{O}$  (Lisiecki and Raymo, 2005), and an abrupt rise in sea level (e.g., Dutton et al., 2009). However, due to large age uncertainties, the exact timing of THIIa in marine and ice records remains unclear. To resolve this issue, the timing of THIIa has been previously determined by precisely dated Chinese stalagmites, which



reveal millennial-scale weak monsoon intervals that correspond to meltwater discharge events in the North Atlantic (Cheng et al., 2009, 2016). The exact weak monsoon interval corresponding to TIIIa, however, remains a topic of debate. Cheng et al. (2009) first interpreted TIIIa as the weak monsoon interval occurring at  $228 \pm 0.8$  ka. Cheng et al. (2016) later revised this interpretation by associating TIIIa with the weak monsoon interval at  $217.1 \pm 0.9$  ka.

An abrupt rise in Spannagel  $\delta^{18}\text{O}_\text{c}$  between 216.8 and 216.1 ( $\pm 0.5$ ) ka supports the timing of TIIIa defined in Cheng et al. (2016). Similar to TIII, a brief negative excursion in Spannagel  $\delta^{18}\text{O}_\text{c}$  prior to the abrupt rise may correspond to the peak in North Atlantic IRD at 216 ka (Fig. 4; Channell et al., 2012) that, when aligned to our chronology, suggests that a major meltwater pulse associated with TIIIa occurred no later than  $216.9 \pm 0.5$  ka. This timing agrees within uncertainties with the Chinese monsoon weak interval at  $217.1 \pm 0.9$  ka. Our record reveals that the onset of Spannagel  $\delta^{18}\text{O}_\text{c}$  increase occurred 1.2 ky after peak  $65^\circ\text{N}$  summer insolation. A lack of change in stable isotopes from Mediterranean-dominated records during this time (e.g., Columbu et al., 2019) further suggests the abrupt increase of Spannagel  $\delta^{18}\text{O}_\text{c}$  was primarily driven by warming temperatures in the Austrian Alps (Fig. 5).

## 5.4 MIS 7c and 7a

High  $\delta^{18}\text{O}$  values associated with MIS 7c occur between 215.7 and 212.9 ( $\pm 0.4$ ) ka, with slightly lower values ( $\sim -10.6\text{‰}$ ) extending until  $212.0 \pm 0.4$  ka (Fig. 3).  $\delta^{18}\text{O}$  drops abruptly between 212.0 and 211.7 ( $\pm 0.4$ ) ka and remains low between 211.7 and 204.1 ( $\pm 0.4$ ) ka. This period of depleted  $\delta^{18}\text{O}$  values coincides within uncertainties with low  $65^\circ\text{N}$  summer insolation (207 ka) associated with MIS 7b. Spannagel  $\delta^{18}\text{O}$  rises between 204.1 and 201.5 ( $\pm 0.4$ ) ka and remains high for the remainder of MIS 7a until 197.1 ( $\pm 0.3$ ) ka.

Maximum  $\delta^{18}\text{O}_\text{c}$  values during MIS 7a and 7c indicate warmer winter temperatures in the Alps relative to MIS 7e, with MIS 7a the warmest substage. This MIS 7 substage comparison is in agreement with planktonic foraminiferal assemblages on an Iberian Margin sediment core, which suggest higher winter temperatures ( $+1.5^\circ\text{C}$ ) during MIS 7a relative to MIS 7e (Desprat et al., 2006). European micropaleontological data indicate that MIS 7c and 7a had the longest duration, the most diverse and complete forest succession, and the warmest temperatures relative to MIS 7e (Penaud et al., 2008; Tzedakis et al., 2003; Roucoux et al., 2008). Enriched Spannagel  $\delta^{18}\text{O}_\text{c}$  values during MIS 7a and 7c may have been further amplified by an increase in northerly advection from the Mediterranean, as suggested by humid conditions in Sardinia (Columbu et al., 2019) and eastern Mediterranean sapropel deposits (e.g., Ziegler et al., 2010), although the extent to which Mediterranean-sourced precip-

itation influences the  $\delta^{18}\text{O}$  signature at our study site is still unclear.

Spötl et al. (2008) proposed that four fluorescent inclusions (i.e., dust layers) identified in SPA 121 reflect a partial retreat (or repeated partial retreats) of the Hintertux Glacier. Our updated chronology places the timing of the dust layers at  $214.3 \pm 0.4$  ka, which coincides with maximum obliquity forcing (Fig. 3; Berger, 1978). This finding supports previous work which argues that changes in obliquity act as a major control on Alpine glacier mass balance by influencing the latitudinal distribution of solar radiation (e.g., Huybers, 2006). High obliquity and insolation forcing likely drove increased ablation of the Hintertux Glacier and warm regional temperatures (as suggested by maximum MIS 7c  $\delta^{18}\text{O}_\text{c}$  values) at  $214.3 \pm 0.4$  ka.

## 5.5 MIS 7–6 transition

A drop in Spannagel  $\delta^{18}\text{O}$  starting at  $197.1 \pm 0.2$  ka marks the end of MIS 7a in the Alps (Fig. 3). We define the Spannagel MIS 7–6 transition to between 197.1–191.4 ( $\pm 0.3$ ) ka, which coincides with a drop of the Mediterranean Sea level, as shown by Bard et al. (2002). Two newly collected stalagmites from this cave (SPA146 and 183) that grew between 191.8 and 182.3 ( $\pm 0.6$ ) ka provide additional records of the late MIS 7a-to-6e transition and early MIS 6e. All three stalagmites show a gradual decreasing trend in  $\delta^{18}\text{O}_\text{c}$  until approximately 187 ka. A lack of calcite deposition after  $182.3 \pm 0.2$  ka suggests unfavorable conditions in Spannagel Cave, possibly related to due to partly cold-base conditions of the glacier above the cave.

## 6 Conclusions

The response of climatically sensitive regions to glacial–interglacial cycles and their abrupt transitions provides key insight into the timing of global climate change. In this study, we present the first ever paleorecord of MIS 7 with relative age uncertainties  $< 2\text{‰}$ . Using this chronology, we can determine the precise timing and duration of climate variations in the Austrian Alps in response to the MIS 7 substages and associated glacial terminations. Following the start of speleothem growth, an abrupt increase of  $\delta^{18}\text{O}$  values at  $242.5 \pm 0.3$  ka marks the onset of regional warming associated with TIII. The ensuing interglacial period (MIS 7e) is characterized by enriched  $\delta^{18}\text{O}$  values ( $> -10\text{‰}$ ) from 241.8 to 236.0 ( $\pm 0.3$ ) ka. Depleted  $\delta^{18}\text{O}$  values ( $< -12\text{‰}$ ) between 234.3 and 216.9 ( $\pm 0.3$ ) ka coincide with the Northern Hemisphere cool period. Similar to TIII, a brief negative excursion in Spannagel  $\delta^{18}\text{O}_\text{c}$  prior to the abrupt rise associated with TIIIa suggests that a major meltwater pulse occurred in the North Atlantic around 216.9 ka. An abrupt shift towards higher  $\delta^{18}\text{O}$  values at  $216.8 \pm 0.3$  ka marks the onset of regional warming associated with TIIIa. Two periods of high  $\delta^{18}\text{O}$  values between 215.7–212.9 ( $\pm 0.4$ ) ka and 201.8–

197.1 ( $\pm 0.5$ ) ka coincide with interglacial periods MIS 7c and 7a, respectively. A final shift towards lower  $\delta^{18}\text{O}$  values from 197.1 to 191.4 ( $\pm 0.3$ ) ka coincides with the MIS 7–6 transition. In total, this multi-stalagmite record provides important chronological constraints on climate shifts in the Austrian Alps associated with MIS 7 while providing new insight into the timing of millennial-scale changes in the North Atlantic realm.

**Data availability.** The data presented in this paper are available for download from the NOAA/World Data Service for Paleoclimatology archives: <https://www.ncdc.noaa.gov/paleo/study/33653> (Wendt et al., 2021).

**Supplement.** The supplement related to this article is available online at: <https://doi.org/10.5194/cp-17-1443-2021-supplement>.

**Author contributions.** CS collected the samples. KAW and XL conducted measurements and analyzed results. HC, RLE, and CS provided scientific guidance, laboratory facilities, and funding. All authors contributed to the final manuscript.

**Competing interests.** The authors declare that they have no conflict of interest.

**Disclaimer.** Publisher's note: Copernicus Publications remains neutral with regard to jurisdictional claims in published maps and institutional affiliations.

**Acknowledgements.** Special thanks are owed to Manuela Wimmer and Mathieu Pythoud for their assistance in the laboratory.

**Financial support.** This research has been supported by grants from the Austrian Science Fund (FWF) awarded to Christoph Spötl, NSFC 41888101 to Hai Cheng, and NSF1702816 to R. Lawrence Edwards.

**Review statement.** This paper was edited by Amaelle Landais and reviewed by two anonymous referees.

## References

Andersen, M. B., Stirling, C. H., Potter, E. K., Halliday, A. N., Blake, S. G., McCulloch, M. T., Ayling, B. F., and O'Leary, M. J.: The timing of sea-level high-stands during Marine Isotope Stages 7.5 and 9: constraints from the uranium-series dating of fossil corals from Henderson Island, *Geochim. Cosmochim. Ac.*, 74, 3598–3620, <https://doi.org/10.1016/j.gca.2010.03.020>, 2010.

Auer, I., Böhm, R., Jurkovic, A., Lipa, W., Orlik, A., Potzmann, R., Schöner, W., Ungersböck, M., Matulla, C., Briffa, K., Jones, P., Efthymiadis, D., Brunetti, M., Nanni, T., Maugeri, M., Mercalli, L., Mestre, O., Moisselin, J.-M., Begert, M., Müller-Westermeier, G., Kveton, V., Bochnicek, O., Stastny, P., Lapin, M., Szalai, S., Szentimrey, T., Cegnar, T., Dolinar, M., Gajic-Capka, M., Zaninovic, K., Majstorovic, Z., and Niepova, E.: HISTALP – historical instrumental climatological surface time series of the Greater Alpine Region, *Int. J. Climatol.*, 27, 17–46, <https://doi.org/10.1002/joc.1377>, 2007.

Badertscher, S., Fleitmann, D., Cheng, H., Edwards, R. L., Gök-türk, O. M., Zumbühl, A., Leuenberger, M., and Tüysüz, O.: Pleistocene water intrusions from the Mediterranean and Caspian seas into the Black Sea, *Nat. Geosci.*, 4, 236–239, <https://doi.org/10.1038/ngeo1106>, 2011.

Bar-Matthews, M., Ayalon, A., Gilmour, M., Matthews, A., and Hawkesworth, C. J.: Sea–land oxygen isotopic relationships from planktonic foraminifera and speleothems in the Eastern Mediterranean region and their implication for paleorainfall during interglacial intervals, *Geochim. Cosmochim. Ac.*, 67, 3181–3199, [https://doi.org/10.1016/S0016-7037\(02\)01031-1](https://doi.org/10.1016/S0016-7037(02)01031-1), 2003.

Bard, E., Antonioli, F., and Silenzi, S.: Sea-level during the penultimate interglacial period based on a submerged stalagmite from Argentarola Cave (Italy), *Earth Planet. Sc. Lett.*, 196, 135–146, [https://doi.org/10.1016/S0012-821X\(01\)00600-8](https://doi.org/10.1016/S0012-821X(01)00600-8), 2002.

Bazin, L., Landais, A., Lemieux-Dudon, B., Toyé Mahamadou Kele, H., Veres, D., Parrenin, F., Martinerie, P., Ritz, C., Capron, E., Lipenkov, V., Loutre, M.-F., Raynaud, D., Vinther, B., Svensson, A., Rasmussen, S. O., Severi, M., Blunier, T., Leuenberger, M., Fischer, H., Masson-Delmotte, V., Chappellaz, J., and Wolff, E.: An optimized multi-proxy, multi-site Antarctic ice and gas orbital chronology (AICC2012): 120–800 ka, *Clim. Past*, 9, 1715–1731, <https://doi.org/10.5194/cp-9-1715-2013>, 2013.

Berger, A.: Long-term variations of daily insolation and Quaternary climatic changes, *J. Atmos. Sci.*, 35, 2362–2367, [https://doi.org/10.1175/1520-0469\(1978\)035<2362:LTVODI>2.0.CO;2](https://doi.org/10.1175/1520-0469(1978)035<2362:LTVODI>2.0.CO;2), 1978.

Boch, R., Cheng, H., Spötl, C., Edwards, R. L., Wang, X., and Häuselmann, Ph.: NALPS: a precisely dated European climate record 120–60 ka, *Clim. Past*, 7, 1247–1259, <https://doi.org/10.5194/cp-7-1247-2011>, 2011.

Channell, J. E., Hodell, D. A., Romero, O., Hillaire-Marcel, C., de Vernal, A., Stoner, J. S., Mazaud, A., and Röhl, U.: A 750-kyr detrital-layer stratigraphy for the North Atlantic (IODP sites U1302–U1303, Orphan Knoll, Labrador Sea), *Earth Planet. Sc. Lett.*, 317, 218–230, <https://doi.org/10.1016/j.epsl.2011.11.029>, 2012.

Cheng, H., Edwards, R. L., Broecker, W. S., Denton, G. H., Kong, X., Wang, Y., Zhang, R., and Wang, X.: Ice age terminations, *Science*, 326, 248–252, <https://doi.org/10.1126/science.1177840>, 2009.

Cheng, H., Edwards, R. L., Shen, C. C., Polyak, V. J., Asmerom, Y., Woodhead, J., Hellstrom, J., Wang, Y., Kong, X., Spötl, C., Wang, X., and Alexander, E. C.: Improvements in  $^{230}\text{Th}$  dating,  $^{230}\text{Th}$  and  $^{234}\text{U}$  half-life values, and U–Th isotopic measurements by multi-collector inductively coupled plasma mass spectrometry, *Earth Planet. Sc. Lett.*, 371, 82–91, <https://doi.org/10.1016/j.epsl.2013.04.006>, 2013.

- Cheng, H., Edwards, R. L., Sinha, A., Spötl, C., Yi, L., Chen, S., Kelly, M., Kathayat, G., Wang, X., Li, X., Kong, X., Wang, Y., Ning, Y., and Zhang, H.: The Asian monsoon over the past 640,000 years and ice age terminations, *Nature*, 534, 640–646, <https://doi.org/10.1038/nature18591>, 2016.
- Columbu, A., Spötl, C., De Waele, J., Yu, T. L., Shen, C. C., and Gázquez, F.: A long record of MIS 7 and MIS 5 climate and environment from a western Mediterranean speleothem (SW Sardinia, Italy), *Quaternary Sci. Rev.*, 220, 230–243, <https://doi.org/10.1016/j.quascirev.2019.07.023>, 2019.
- Craig, G., Bouman, C., Lloyd, N., Trinquier, A., and Schwieters, J. B.: Dynamic response time correction algorithms for high precision isotope ratio measurements using high gain current amplifier technology, *Goldschmidt Conf. Abstr.* 554, 2016.
- Craig, G., Hu, Z., Zhang, A., Lloyd N. S., Bouman C., and Schwieters J. B.: Dynamic time correction for high precision isotope ratio measurements: Thermo Scientific Neptune Plus MC-ICP-MS with 1013  $\Omega$  amplifier technology, Thermo Scientific technical note 30396, Thermo Fisher Scientific Inc., Waltham, Massachusetts, USA, 2017.
- Denniston, R. F., Houts, A. N., Asmerom, Y., Wanamaker Jr., A. D., Haws, J. A., Polyak, V. J., Thatcher, D. L., Altan-Ochir, S., Borowske, A. C., Breitenbach, S. F. M., Ummenhofer, C. C., Regala, F. T., Benedetti, M. M., and Bicho, N. F.: A stalagmite test of North Atlantic SST and Iberian hydroclimate linkages over the last two glacial cycles, *Clim. Past*, 14, 1893–1913, <https://doi.org/10.5194/cp-14-1893-2018>, 2018.
- Denton, G. H., Anderson, R. F., Toggweiler, J. R., Edwards, R. L., Schaefer, J. M. and Putnam, A. E.: The last glacial termination, *Science*, 328, 5986, 1652–1656, <https://doi.org/10.1126/science.1184119>, 2010.
- Desprat, S., Sánchez Goñi, M. F., Turon, J. L., Duprat, J., Malaizé, B., and Peyrouquet, J. P.: Climatic variability of Marine Isotope Stage 7: direct land–sea–ice correlation from a multiproxy analysis of a north-western Iberian margin deep-sea core, *Quaternary Sci. Rev.*, 25, 1010–1026, <https://doi.org/10.1016/j.quascirev.2006.01.001>, 2006.
- Dutton, A., Bard, E., Antonioli, F., Esat, T. M., Lambeck, K., and McCulloch, M. T.: Phasing and amplitude of sea-level and climate change during the penultimate interglacial, *Nat. Geosci.*, 2, 355–359, <https://doi.org/10.1038/ngeo470>, 2009.
- Drysdale, R. N., Hellstrom, J. C., Zanchetta, G., Fallick, A. E., Goñi, M. S., Couchoud, I., McDonald, J., Maas, R., Lohmann, G. and Isola, I.: Evidence for obliquity forcing of glacial termination II, *Science*, 325, 5947, 1527–1531, <https://doi.org/10.1126/science.1170371>, 2009.
- Edwards, R. L., Chen, J. H., and Wasserburg, G. J.:  $^{238}\text{U}$ – $^{234}\text{U}$ – $^{230}\text{Th}$ – $^{232}\text{Th}$  systematics and the precise measurement of time over the past 500,000 years, *Earth Planet. Sc. Lett.*, 81, 175–192, [https://doi.org/10.1016/0012-821X\(87\)90154-3](https://doi.org/10.1016/0012-821X(87)90154-3), 1987.
- Field, R.: Observed and modeled controls on precipitation  $\delta^{18}\text{O}$  over Europe: From local temperature to the Northern Annular Mode, *J. Geophys. Res.-Atmos.*, 115, D12101, <https://doi.org/10.1029/2009JD013370>, 2010.
- Francke, A., Wagner, B., Just, J., Leicher, N., Gromig, R., Baumgarten, H., Vogel, H., Lacey, J. H., Sadori, L., Wonik, T., Leng, M. J., Zanchetta, G., Sulpizio, R., and Giaccio, B.: Sedimentological processes and environmental variability at Lake Ohrid (Macedonia, Albania) between 637 ka and the present, *Biogeosciences*, 13, 1179–1196, <https://doi.org/10.5194/bg-13-1179-2016>, 2016.
- Hager, B. and Foelsche, U.: Stable isotope composition of precipitation in Austria, *Austrian J. Earth Sci.*, 108, 2–13, <https://doi.org/10.17738/ajes.2015.0012>, 2015.
- Hodell, D. A., Channell, J. E., Curtis, J. H., Romero, O. E., and Röhl, U.: Onset of “Hudson Strait” Heinrich events in the eastern North Atlantic at the end of the middle Pleistocene transition ( $\sim 640$  ka)?, *Paleoceanography*, 23, PA4218, <https://doi.org/10.1029/2008PA001591>, 2008.
- Holzkämper, S., Mangini, A., Spötl, C., and Mudelsee, M.: Timing and progression of the Last Interglacial derived from a high alpine stalagmite, *Geophys. Res. Lett.*, 31, L07201, <https://doi.org/10.1029/2003GL019112>, 2004.
- Holzkämper, S., Spötl, C., and Mangini, A.: High-precision constraints on timing of Alpine warm periods during the middle to late Pleistocene using speleothem growth periods, *Earth Planet. Sc. Lett.*, 236, 751–764, <https://doi.org/10.1016/j.epsl.2005.06.002>, 2005.
- Huss, M.: Extrapolating glacier mass balance to the mountain-range scale: the European Alps 1900–2100, *The Cryosphere*, 6, 713–727, <https://doi.org/10.5194/tc-6-713-2012>, 2012.
- Huybers, P.: Early Pleistocene glacial cycles and the integrated summer insolation forcing, *Science*, 313, 508–511, <https://doi.org/10.1126/science.1125249>, 2006.
- Johnston, V. E., Borsato, A., Frisia, S., Spötl, C., Dublyansky, Y., Töchterle, P., Hellstrom, J. C., Bajo, P., Edwards, R. L., and Cheng, H.: Evidence of thermophilisation and elevation-dependent warming during the Last Interglacial in the Italian Alps, *Sci. Rep.-UK*, 8, 2680, <https://doi.org/10.1038/s41598-018-21027-3>, 2018.
- Kaiser, A., Scheifinger, H., Kralik, M., Papesch, W., Rank, D., and Stichler, W.: Links between meteorological conditions and spatial/temporal variations in long-term isotope records from the Austrian precipitation network, in: *Study of Environmental Change using Isotope Techniques*, Intern. Atomic Energy Agency, Vienna, 67–76, 2002.
- Lisiecki, L. E. and Raymo, M. E.: A Pliocene–Pleistocene stack of 57 globally distributed benthic  $\delta^{18}\text{O}$  records, *Paleoceanography*, 20, PA1003, <https://doi.org/10.1029/2004PA001071>, 2005.
- Mangini, A., Spötl, C., and Verdes, P.: Reconstruction of temperature in the Central Alps during the past 2000 yr from a  $\delta^{18}\text{O}$  stalagmite record, *Earth Planet. Sc. Lett.*, 235, 741–751, <https://doi.org/10.1016/j.epsl.2005.05.010>, 2005.
- Mangini, A., Verdes, P., Spötl, C., Scholz, D., Vollweiler, N., and Kromer, B.: Persistent influence of the North Atlantic hydrography on central European winter temperature during the last 9000 years, *Geophys. Res. Lett.*, 34, L02704, <https://doi.org/10.1029/2006GL028600>, 2007.
- Martrat, B., Grimalt, J. O., Lopez-Martinez, C., Cacho, I., Sierro, F. J., Flores, J. A., Zahn, R., Canals, M., Curtis, J. H. and Hodell, D. A.: Abrupt temperature changes in the Western Mediterranean over the past 250,000 years, *Science*, 306, 1762–1765, <https://doi.org/10.1126/science.1101706>, 2004.
- Martrat, B., Grimalt, J. O., Shackleton, N. J., de Abreu, L., Hutterli, M. A., and Stocker, T. F.: Four climate cycles of recurring deep and surface water destabilizations on the Iberian margin, *Science*, 317, 502–507, <https://doi.org/10.1126/science.1139994>, 2007.

- Mayr, C., Stojakowits, P., Lempe, B., Blaauw, M., Diersche, V., Grohgan, M., Correa, M. L., Ohlendorf, C., Reimer, P. and Zolitschka, B.: High-resolution geochemical record of environmental changes during MIS 3 from the northern Alps (Nesseltalgraben, Germany), *Quaternary Sci. Rev.*, 218, 122–136, <https://doi.org/10.1016/j.quascirev.2019.06.013>, 2019.
- Moseley, G. E., Spötl, C., Svensson, A., Cheng, H., Brandstätter, S. and Edwards, R. L.: Multi-speleothem record reveals tightly coupled climate between central Europe and Greenland during Marine Isotope Stage 3, *Geology*, 42, 1043–1046, <https://doi.org/10.1130/G36063.1>, 2014.
- Moseley, G. E., Spötl, C., Cheng, H., Boch, R., Min, A., and Edwards, R. L.: Termination-II interstadial/stadial climate change recorded in two stalagmites from the north European Alps, *Quaternary Sci. Rev.*, 127, 229–239, <https://doi.org/10.1016/j.quascirev.2015.07.012>, 2015.
- Murray-Wallace, C. V.: Pleistocene coastal stratigraphy, sea-level highstands and neotectonism of the southern Australian passive continental margin – a review, *J. Quaternary Sci.*, 17, 469–489, <https://doi.org/10.1002/jqs.717>, 2002.
- Past Interglacials Working Group of PAGES: Interglacials of the last 800,000 years, *Rev. Geophys.*, 54, 162–219, <https://doi.org/10.1002/2015RG000482>, 2016.
- Penaud, A., Eynaud, F., Turon, J. L., Zaragosi, S., Marret, F., and Bourillet, J. F.: Interglacial variability (MIS 5 and MIS 7) and dinoflagellate cyst assemblages in the Bay of Biscay (North Atlantic), *Mar. Micropaleontol.*, 68, 136–155, <https://doi.org/10.1016/j.marmicro.2008.01.007>, 2008.
- Pérez-Mejías, C., Moreno, A., Sancho, C., Bartolomé, M., Stoll, H., Cacho, I., Cheng, H., and Edwards, R. L.: Abrupt climate changes during Termination III in Southern Europe, *P. Natl. Acad. Sci. USA*, 114, 10047–10052, <https://doi.org/10.1073/pnas.1619615114>, 2017.
- Renssen, H. and Isarin, R. F. B.: The two major warming phases of the last deglaciation at  $\sim 14.7$  and  $\sim 11.5$  kcalBP in Europe: climate reconstructions and AGCM experiments, *Global Planet. Change*, 30, 117–153, [https://doi.org/10.1016/S0921-8181\(01\)00082-0](https://doi.org/10.1016/S0921-8181(01)00082-0), 2001.
- Robinson, L. F., Henderson, G. M., and Slowey, N. C.: U–Th dating of marine isotope stage 7 in Bahamas slope sediments, *Earth Planet. Sc. Lett.*, 196, 175–187, [https://doi.org/10.1016/S0012-821X\(01\)00610-0](https://doi.org/10.1016/S0012-821X(01)00610-0), 2002.
- Roucoux, K. H., Tzedakis, P. C., Frogley, M. R., Lawson, I. T., and Preece, R. C.: Vegetation history of the marine isotope stage 7 interglacial complex at Ioannina, NW Greece, *Quaternary Sci. Rev.*, 27, 1378–1395, <https://doi.org/10.1016/j.quascirev.2008.04.002>, 2008.
- Schürch, M., Kozel, R., Schotterer, U., and Tripet, J. P.: Observation of isotopes in the water cycle – the Swiss National Network (NISOT), *Environ. Geol.*, 45, 1–11, 2003.
- Shen, C. C., Edwards, R. L., Cheng, H., Dorale, J. A., Thomas, R. B., Moran, S. B., Weinstein, S. E., and Edmonds, H. N.: Uranium and thorium isotopic and concentration measurements by magnetic sector inductively coupled plasma mass spectrometry, *Chem. Geol.*, 185, 165–178, [https://doi.org/10.1016/S0009-2541\(01\)00404-1](https://doi.org/10.1016/S0009-2541(01)00404-1), 2002.
- Sodemann, H. and Zubler, E.: Seasonal and inter-annual variability of the moisture sources for Alpine precipitation during 1995–2002, *Int. J. Climatol.*, 30, 947–961, <https://doi.org/10.1002/joc.1932>, 2010.
- Spötl, C. and Mangini, A.: Stalagmite from the Austrian Alps reveals Dansgaard–Oeschger events during isotope stage 3: Implications for the absolute chronology of Greenland ice cores, *Earth Planet. Sc. Lett.*, 203, 507–518, [https://doi.org/10.1016/S0012-821X\(02\)00837-3](https://doi.org/10.1016/S0012-821X(02)00837-3), 2002.
- Spötl, C. and Mangini, A.: Speleothems and paleoglaciologists, *Earth Planet. Sc. Lett.*, 254, 323–331, <https://doi.org/10.1016/j.epsl.2006.11.041>, 2007.
- Spötl, C. and Mangini, A.: Paleohydrology of high-elevation, glacier-influenced karst system in the central Alps (Austria), *Austrian J. Earth Sci.*, 103, 92–105, 2010.
- Spötl, C. and Pavuza, R.: Höhlenatmosphäre, in: *Höhlen und Karst in Österreich*, edited by: Spötl, C., Plan, L. and Christian, E., Oberösterreichisches Landesmuseum, Linz, 123–138, 2016.
- Spötl, C., Mangini, A., Bums, S. J., Frank, N., and Pavuza, R.: Speleothems from the high-alpine Spannagel cave, Zillertal Alps (Austria), in: *Studies of cave sediments*, edited by: Sasowsky, I. D. and Mylroie, J., Springer, Boston, MA, USA, 243–256, [https://doi.org/10.1007/978-1-4419-9118-8\\_13](https://doi.org/10.1007/978-1-4419-9118-8_13), 2004.
- Spötl, C., Mangini, A., and Richards, D. A.: Chronology and paleoenvironment of Marine Isotope Stage 3 from two high-elevation speleothems, Austrian Alps, *Quaternary Sci. Rev.*, 25, 1127–1136, <https://doi.org/10.1016/j.quascirev.2005.10.006>, 2006.
- Spötl, C., Holzkämper, S., and Mangini, A.: The Last and the Penultimate Interglacial as recorded by speleothems from a climatically sensitive high-elevation cave site in the Alps, *Developments in Quaternary Science*, 7, 471–491, [https://doi.org/10.1016/S1571-0866\(07\)80056-X](https://doi.org/10.1016/S1571-0866(07)80056-X), 2007.
- Spötl, C., Scholz, D., and Mangini, A.: A terrestrial U/Th-dated stable isotope record of the Penultimate Interglacial, *Earth Planet. Sc. Lett.*, 276, 283–292, <https://doi.org/10.1016/j.epsl.2008.09.029>, 2008.
- Thompson, W. G. and Goldstein, S. L.: Open-system coral ages reveal persistent suborbital sea-level cycles, *Science*, 308, 401–404, <https://doi.org/10.1126/science.1104035>, 2005.
- Tzedakis, P. C., McManus, J. F., Hooghiemstra, H., Oppo, D. W., and Wijmstra, T. A.: Comparison of changes in vegetation in northeast Greece with records of climate variability on orbital and suborbital frequencies over the last 450 000 years, *Earth Planet. Sc. Lett.*, 212, 197–212, [https://doi.org/10.1016/S0012-821X\(03\)00233-4](https://doi.org/10.1016/S0012-821X(03)00233-4), 2003.
- van Husen, D.: *Die Ostalpen in den Eiszeiten*, Geologische Bundesanstalt, Vienna, 1–24, 1987.
- Wendt, K. A., Li, X. L., Edwards, R. L., Cheng, H., and Spötl, C.: Spannagel Cave, Austria MIS 7 (247–182 ka) Stalagmite Oxygen Isotope Data, NOAA/World Data Service for Paleoclimatology archives, available at: <https://www.ncdc.noaa.gov/paleo/study/33653>, last access: 1 July 2021.
- Wilcox, P. S., Honiat, C., Trüssel, M., Edwards, R. L. and Spötl, C.: Exceptional warmth and climate instability occurred in the European Alps during the Last Interglacial period, *Communications Earth & Environment*, 1, 1–6, <https://doi.org/10.1038/s43247-020-00063-w>, 2020.
- Ziegler, M., Tuenter, E., and Lourens, L. J.: The precession phase of the boreal summer monsoon as viewed from the eastern Mediterranean (ODP Site 968), *Quaternary Sci. Rev.*, 29, 1481–1490, <https://doi.org/10.1016/j.quascirev.2010.03.011>, 2010.